## UPDATE III WITH EXECUTIVE SUMMARY

#### **Application to the**

South Carolina Transportation Infrastructure Bank

SUBMITTED BY:
DORCHESTER COUNTY
SOUTH CAROLINA

**NOVEMBER 20, 2006** 

Update I April 27, 2011

Update II November 11, 2011

**February 1, 2013** 



WILLIAM R. HEARN, JR. CHAIRMAN

GEORGE H. BAILEY VICE-CHAIRMAN

JASON L. WARD COUNTY ADMINISTRATOR

SANDY W. LAWLEY CLERK TO COUNCIL



WILLIE R. DAVIS

DAVID CHINNIS

LARRY S. HARGETT

CARROLL S. DUNCAN

JAY BYARS

#### COUNTY COUNCIL OF DORCHESTER COUNTY

201 JOHNSTON STREET

ST. GEORGE, SOUTH CAROLINA 29477

(843) 563-0196 FAX (843) 563-0137

SUMMERVILLE (843) 832-0043 FAX (843) 875-8509

February 1, 2013

Mr. Don Leonard, Chairman South Carolina Transportation Infrastructure Bank P.O. Box 191 Columbia, SC 29202

Re: Dorchester County Application for Financial Assistance from the South Carolina Transportation Infrastructure Bank

#### Dear Chairman Leonard:

On behalf of Dorchester County Council, I would like to submit to you Dorchester County's revised application for assistance from the Transportation Infrastructure Bank. The following are the county's priorities for the projects: the construction of Berlin Myers Parkway Phase 3 from SC Route 165 to US Route 17A; the widening of U.S. Route 78 Phase 3 from two lanes to five lanes; and the Orangeburg Loop, widening a portion of Orangeburg Road, Mallard Road, and Jedburg Road from two lanes to five lanes towards Interstate 26.

All of these projects are critical to helping our businesses grow, improving our citizens' quality of life, and promoting our community as a great place to visit, live, work, and play. It is vitally important to our economic future to maintain our existing infrastructure and sustain our quality of life, which attracted our corporate citizens and is helping us to attract new corporations and citizens who are locating new businesses that support the economy of our region and state.

The total amount required for the Dorchester County One-Cent Sales Tax Program is \$384.24 million. This includes \$125 million, which has been dedicated to these projects through a one cent sales tax increase made available through a referendum passed by Dorchester County citizens in November, 2004, that allowed the sale of bonds. Our original request from the South Carolina Transportation Infrastructure Bank SIB was for \$213.2 million. Dorchester County is now requesting \$114.84 million

from the South Carolina Transportation Infrastructure Bank based upon having obtained other local, state, and federal funding, totaling approximately \$100 million.

Please find attached a letter from Summerville Mayor Bill Collins supporting this application.

Thank you for considering our revised application. We look forward to hearing your response.

Sincerely,

William R. Hearn, Jr., Chairman Dorchester County Council

Enclosure

William C. Collins, Mayor

Council Members:
Terry Jenkins, Mayor Pro Tem
Walter Bailey
Aaron Brown
Kima Garten-Schmidt
Bob Jackson
William McIntosh



Town Clerk and Treasurer
Lisa L. Wallace
Town Attorney
G.W. Parker

January 31, 2013

Mr. Don Leonard S. C. Transportation Infrastructure Bank P.O. Box 191 Columbia, S.C. 29202

Dear Chairman Leonard:

I write in strong support of Dorchester County's application for \$114.8 million from the S. C. Transportation Infrastructure Bank to complete several badly needed road projects, including completion of the last leg of the Berlin Myers Parkway in Summerville. Dorchester County was the fastest growing county in South Carolina during the last decade and Summerville is now the state's seventh largest city. Completion of the last leg of the Parkway will take some of the traffic off of heavily traveled Highway 17-A and also serve as an evacuation route during emergencies such as hurricanes or earthquakes.

Believing that we at all levels of government need to have some skin in the game, voters in Dorchester County approved a one-cent sales tax program in 2004 that has generated \$125 million which has been dedicated to 22 projects in the county. The Parkway is the number one priority and we now need \$30 million to complete that last leg. Mitigation issues are presently being worked on by the S.C. Department of Transportation and contract engineers as they move toward obtaining permits from the U. S. Army Corps of Engineers. The balance of the \$114.8 million the county seeks will be used on widening of U.S. Highway 78 and construction of the Orangeburg Loop.

I have only been in office for 18 months, but I assure you topics uppermost on the minds of my citizenry are these infrastructure projects.

Mr. Donald Leonard January 31, 2013 Page 2 of 2

Thank you for giving this request your attention. I enjoyed meeting you at Ashley Ridge High School Monday and learning that we have a connection through the late Mark Garner. He was my first boss in my newspaper career and I learned so much from him. He loved and was committed to Myrtle Beach.

Sincerely

Bill Collins

Mayor

Town of Summerville, S.C.

WCC/bve

### EXECUTIVE SUMMARY UPDATE III

**Application to the** 

South Carolina Transportation Infrastructure Bank

> Submitted by: Dorchester County South Carolina November 20, 2006

> > Update I April 27, 2011

Update II November 11, 2011

**February 1, 2013** 



# EXECUTIVE SUMMARY - UPDATE III DORCHESTER COUNTY APPLICATION FOR FINANCIAL ASSISTANCE FROM THE SOUTH CAROLINA TRANSPORTATION INFRASTRUCTURE BANK (SIB)

Dorchester County is updating its application for financial assistance to construct and improve transportation facilities throughout Dorchester County as specified in *Local Question Number 1* on the November 2, 2004 Dorchester County ballot.

#### **BACKGROUND**

November 20, 2006, Dorchester County submitted an application for funding to the STIB. January 26, 2007, the STIB Board visited Dorchester County to view the proposed projects. November 27, 2007, Dorchester County made their formal presentation to the STIB and was approved for grant funding in the amount of \$213.2 million, subject to availability of new funds to the STIB. (See minutes of STIB meeting in Appendix A.) After securing additional sources of funding, April 27, 2011, Dorchester County submitted an updated application with a \$79.2 million reduction in the original grant request with a revised shortfall of \$134 million in the program. Again after securing additional sources of funding, November 11, 2011, Dorchester County submitted an updated application with an \$83.8 million reduction in the original request with a revised shortfall of \$129.4 in the program.

In early 2004 Dorchester County officials and concerned citizens recognized the need to improve transportation in Dorchester County. In May 2004, the Dorchester County Citizens Committee was appointed to study needed transportation improvements and establish highway construction and maintenance requirements for roads, except interstate routes, in Dorchester County. The membership of the committee was established by the Dorchester County Council and mayors of towns and cities within the county. The membership was composed of one member from each district and one member from each town and city.

At the June 27, 2004 meeting, the committee unanimously agreed upon a list of 22 identified road projects to be undertaken at an estimated cost of \$163.1 million dollars. This list of projects, along with a  $1\phi$  proposed sales tax increase, was presented to the Dorchester County voters as *Local Question Number 1* on the November 2, 2004, Dorchester County ballot. The question was approved by the voters.

Since the 1¢ sales tax referendum passed in November 2004, Dorchester County established the Dorchester County Sales Tax Transportation Authority (DCTA) and this group began executing the development, design and construction of the 22 projects. During this process the DCTA partnered with the South Carolina Department of Transportation (SCDOT) in the development of an Intergovernmental Agreement (IGA) since a majority of the projects involved improvements to state owned roads. The IGA was signed on June 29, 2006 between the SCDOT and the DCTA.

Since early 2005, the DCTA and the design team have been diligently working on all 22 projects. During the project development process, detailed studies have been performed and show that some of the 22 projects, as originally scoped, will not provide acceptable results. Due to increased traffic projections, design modifications, construction escalation, and required mitigation, the estimated cost to complete the 22 projects on the list is now \$384.24 million,



which creates a significant shortfall in funding. The 1¢ Sales Tax referendum allowed the sale of bonds to generate a maximum of \$125 million for the Dorchester County Sales Tax Transportation Authority Road Improvement Program (Program).

Since the original funding request from the STIB, through the efforts of Dorchester County, in cooperation with the SCDOT the following additional sources of funding have been allotted to the Program:

Federal Guideshare (CHATS)\$27.00 million
Federal Guideshare (BCDCOG) (committed)\$ 5.60 million
Earmark
ARRA Funds\$ 1.00 million
ARRA Swap Funds\$14.66 million
Safety Funds\$ 3.25 million
2011 Federal Match Program \$ 8.08 million
2012 Federal Match Program
Miscellaneous Area Contributions \$ 2.70 million
Interest & Additional Tax Collection
2013 Federal Match Program
STIB Allocation

It is anticipated that BCDCOG Rural Guideshare Funding will be available to the Program in the amount of an additional \$20 million.

The 1¢ Sales Tax proceeds combined with the above described additional funding, yields an updated funded program amounting to \$269.4 million. Therefore, Dorchester County now has a \$114.84 million shortfall in the program, which is the basis for this application update.

As previously stated, since the original application of November 20, 2006, Dorchester County has diligently been working on their Program and pursuing additional sources of funding wherever possible. This effort demonstrates the local commitment to these projects, and the additional funding secured results in a \$98.36 million reduction in the original grant request from the STIB.

The following pages describe the projects, update the project statuses, update cost estimates, demonstrate current financing assumptions, and demonstrate program approach.

#### **CONTACT PERSON**

Mr. Jason Ward Dorchester County Administrator 201 Johnson Street St. George, South Carolina 29477

Phone: (843) 832-0100 Fax: (843) 563-0137

Email: wardj@dorchestercounty.net



#### **DESCRIPTION OF PROJECTS/ BRIEF STATUS**

The Dorchester County Citizens Committee on June 27, 2004, unanimously agreed upon the following list of 22 projects to be undertaken. On November 2, 2004, Dorchester County voters agreed to a 1¢ sales tax to fund this list of 22 projects:

- 1. Complete construction of Berlin G. Myers Parkway from SC 165 to US 17A. Status: Right-of-way acquired; construction plans and specifications completed; waiting on FEMA approval and U.S. Army Corps of Engineers permit.
- 2. Apply required safety design, construct 6.6 miles, three (3) lane-passing lanes in sections and improve intersections at Jedburg (Road S-18-58) and Deming Way Road (S-18-789) on US 78 from SC 165 to beginning of four (4) lane section in St. George. Total length 24.59 miles.

Status: Phase 1: From near S-18-167 (Sugarhill Road) in St. George to approximately 0.8 miles west of US 178 (11.47 miles)-Under Construction.

Phase 2: From approximately 0.8 miles west of US 178 to near S-22 (Orangeburg Road) (8.2 miles)-Environmental Assessment (EA) Document and Right-of-Way Plans being prepared.

Phase 3: From near S-22 (Orangeburg Road) to near S-165 (W. Richardson Ave.) (5.00 miles)-Environmental Assessment (EA) document and Right-of-Way Plans being prepared.

3. Widen existing two (2) lane section of four (4) lanes with left and right turn lane on SC 642 (Dorchester Road) from Oakbrook just west of Road S-18-199 to US 17A. Total length 5.3 miles.

Status: Under construction.

4. Widen existing 24-foot pavement to 28 feet and resurface US 178 from US- 78 to the Orangeburg County Line. Total length 15.2 miles.

**Status: Complete** 

5. Widen existing 24-foot pavement to 28 feet and resurface US 15, from Grover to the Colleton County Line. Total length 3.4 miles.

**Status: Complete** 

6. Widen existing 20-foot pavement to 24 feet and resurface Road S-18-13, Central Avenue, including intersection improvements at Road S-18-59 (Parsons Road) and replacement of Brick Arch Culvert and realignment of roadway at Road S-18-215. Total length 6.7 miles.

**Status: Complete** 

7. Improve intersection of Road S-18-339 (Gahagan Road) and SC165-Berlin G. Myers Parkway.

**Status: Complete** 



- 8. Widen Road S-18-22, Orangeburg Road from existing 20-foot pavement to 24-foot pavement and resurface from SC 642 (Dorchester Road) to Berkeley County line. Include intersection improvements at Road S-18-35. Total length 9.39 miles. **Status: Complete**
- 9. Resurface street and roads in and adjacent to the Town of Harleyville and repave and reconstruct deteriorated sections of concrete sidewalk to ADA Standards. Resurfacing 9.11 miles; sidewalk rehabilitation 1.74 miles. **Status: Complete**

Status. Complete

10. Resurface streets in the Town of Ridgeville and remove existing asphalt sidewalks and construct sidewalks to ADA Standards. Sidewalks -1.63 miles; resurfacing – 2.79 miles.

**Status: Complete** 

11. Resurface streets and roads in and adjacent to the Town of St. George. Total length 6.18 miles.

**Status: Complete** 

12. Extend Old Fort Road (S-18-662) from Old Fort Estates to Ladson Road (S-18-230). Length 1.2 miles.

**Status: Complete** 

13. Traffic Study and intersection improvements on SC 642 (Dorchester Road) at Robert Bosch Plant.

**Status: Complete** 

14. Pave 260 miles of County and State (SCDOT) dirt roads.

**Status: Under Construction** 

15. Resurface and improve 0.93 miles of Industrial Road (S-18-194) and S-18-84. Total length 9.40 miles.

**Status: Complete** 

16. Resurface and widen SC 453 at intersection of Interstate 26 from Circle Cement Plant to S-18-50.

**Status: Complete** 

17. Future Drive from American LaFrance to Westcott.

**Status: Complete** 

- 18. Old Fort Road Oakbrook Elementary School to Palmetto Commerce Parkway. **Status: Removed from Program**
- 19. Patriots Blvd. from Appian Way to Wescott.

**Status: Complete** 



20. Widen SC 165 (Bacons Bridge Road) from two (2) lanes to four (4) lanes with center turning lanes from end of 4-lane section to SC 61. Includes intersection alignment at Mikel Drive (S-18-505) and Edisto Drive (S-18-260). Length 4.0 miles.

**Status: Under construction.** 

21. Lincoln Blvd. from SC 642 (Dorchester Road) to Road S-18-62 (Ashley Phosphate Road).

**Status: Complete** 

22. Intersection improvements on SC 642 (Dorchester Road) at Indigo Fields Subdivision.

**Status: Complete** 

In the original STIB Application of November 20, 2006, and approved November 27, 2007, financial assistance was requested to enable five (5) of the major projects to be constructed. Since that time, in an effort to keep the projects progressing, additional sources of funding were secured, scope reductions were implemented, and funding was reallocated between projects. Following are the five (5) projects, their current descriptions, and current cost estimates.

- 1. Complete construction of Berlin G. Myers Parkway from SC 165 to US 17A. Length: 3.3 miles; cost: \$79.48 million.
- 2. Widen SC 642 (Dorchester Road) from two (2) lanes to five (5) lanes from Oakbrook just west of Road S-18-199 (Trolley Road) to US 17A. Length: 5.3 miles; cost: \$39.83 million. (Scope of project was reduced.)
- 3. Widen SC 165 (Bacons Bridge Road) from two (2) lanes to five (5) lanes from end of the existing four (4) lane section to new Ashley Ridge High School. Total Length: 6.5 miles; cost: \$49.99 million. (From existing 4-lane section to SC 61: Length: 4.0 miles; cost: \$36.99 million) (From SC 61 to new Ashley Ridge High School: Length: 2.5 miles; cost: \$13.0 million)
- 4. Widen US 78 from two (2) lanes to five (5) lanes in certain sections and apply required safety design from S-65 (W. Richardson Avenue) in Summerville to the beginning of the existing four (4) lane section in St. George.

Total Length: 24.67 miles; cost: \$70.90 million. (Phase 1: Length: 11.47 miles; cost: \$11.70 million) (Phase 2: Length: 8.20 miles; cost: \$24.80 million)

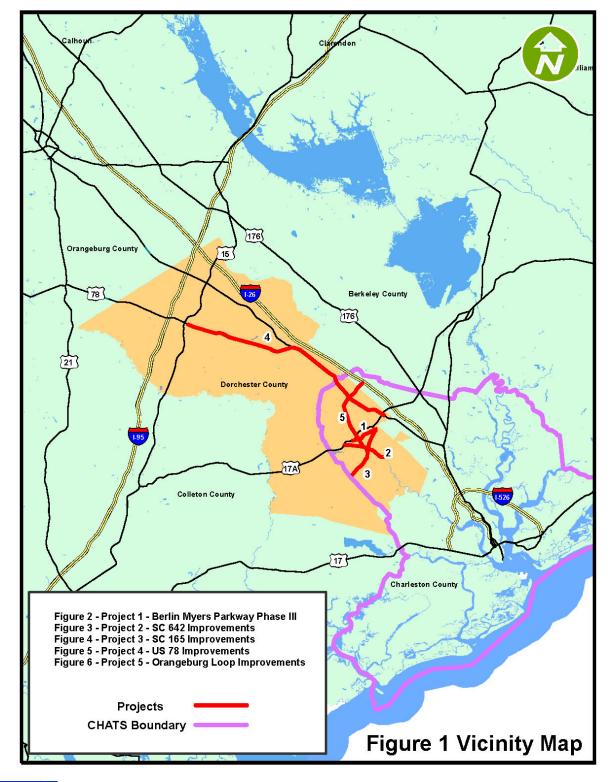
(Phase 3: Length: 5.00 miles; cost: \$34.40 million)

5. Orangeburg Loop: Widen Road S-18-22 (Orangeburg Road) from two (2) lanes to five (5) lanes from SC 642 (Dorchester Road) to S-18-58; widen S-18-58/S-8-16 from two (2) lanes to five (5) lanes to I-26. Length: 9.3 miles; cost \$65.0 million.



Four of the five projects, although with minor scope variations, were included on the list from the Dorchester County Citizens Committee and subsequently approved by the Dorchester County voters on November 2, 2004. The fifth project, Orangeburg Loop, is included in the Capital Improvement Plan (CIP) for Dorchester County (November 23, 2010).

These five (5) projects are shown in **Figure 1**.





#### Project 1: Berlin G. Myers Parkway Extension

#### **Project Description**

The completion of the Berlin G. Myers Parkway is from SC 165 to US 17A. This will be the third and final phase of the Berlin G. Myers Parkway project to provide a limited access roadway from Interstate 26 to the southwest side of Summerville. There will be at-grade intersections at Luden Road, Greenwave Boulevard, US 17A and Orangeburg Road. There will be a single point urban interchange (SPUI) at SC 165 (E. Carolina Avenue). The design for the major portion of the project will consist of two (2) travel lanes in each direction with curb and gutter. The median will be 14 feet wide, consisting of a 2-foot curb and gutter on each side and a 10-foot wide planted section in the middle.

#### **Project Schedule**

- Final Environmental Assessment approved May 31, 2006
- Right-of-Way Acquisition Complete
- Final Roadway and Bridge Design Complete
- Design Revisions Underway for Mitigating Floodplain Impacts
- FEMA Approval and USACE Permit Required

#### **Project Need**

The Berlin G. Myers Parkway project was developed to be a limited access roadway from Interstate 26 to the southwest side of Summerville and to relieve traffic congestion on various transportation facilities in the Summerville area, primarily US 17A and SC 165 (Bacons Bridge Road). Although intended to principally serve through traffic, growth in the region has resulted in additional needs. An additional role of the project will now be to serve local traffic, providing a safer and quicker access to Interstate 26.

The table shows the projected Average Daily Traffic Counts (ADT) for the design year 2030.

Area of Projected Traffic on Parkway	<u>2030 ADT</u>
E. Carolina Ave. to Luden Road	28,700
Luden Road to Orangeburg Road	18,100
Orangeburg Road to US 17A	13,900

#### **Project 2: SC 642 (Dorchester Road) Improvements**

#### **Project Description (Scope was reduced from November 20, 2006 STIB Application)**

- Realign SC 642 at US 17A to improve intersection
- Widen from 2 to 5 lanes with 4-foot paved and 6-foot grass shoulders from US 17A to Oak Drive
- Widen from 2 to 5 lanes with curb and gutter and 10-foot multi-use path on the north side from Oak Drive to near S-199 (Trolley Road)
- Widen culvert at Sawmill Branch



#### **Project Schedule**

- Bids received on March 15, 2011
- Began Construction June 2011

#### **Project Need**

Due to existing traffic congestion and associated delays, the purpose of the proposed project is to improve traffic flow as well as reduce congestion and delays by constructing additional travel lanes. In addition, bicycles and pedestrians will be accommodated with better accessibility. Intersection improvements will be constructed at US 17A, SC 165 (Bacons Bridge Road), and S-18-22 (Orangeburg Road).

The table shown compares the 2005 Average Daily Traffic Counts (ADT) with the projected ADT for 2030. The ADT for 2030 includes the completion of other sales tax projects.

Area of Traffic Data on SC 642	2005 ADT	2030 ADT
US 17 to S-18-22	6,800	18,244
S-18-22 to SC 165	17,300	40,421
SC 165 to S-18-199	23,000	49,144

#### **Project 3: SC 165 (Bacons Bridge Road) Improvements**

#### **Project Description**

Widen of SC 165 (Bacons Bridge Road) from two (2) lanes to five (5) lanes from the end of the existing four (4) lane section near secondary road S-18-199 (Trolley Road) to the new Ashley Ridge High School south of SC 61 (Ashley River Road). Total Length: 6.5 miles.

(Bacons Bridge Road Phase: Widening to 5 lanes from existing 4-lane section to SC 61: Length: 4.0 miles)

(Delemar Highway Phase: Widening to 5 lanes from SC 61 to new High School: Length: 2.5 miles)

SC 165 (Bacons Bridge Road) was in the original Referendum as Project 20. The Delemar Highway Phase was added in order to widen SC 165 to the new Ashley Ridge High School.

#### **Project Schedule SC 165** (Bacons Bridge Road Phase)

- Bids received August 21, 2012
- Began Construction October 2012

#### **Project Schedule SC 165** (Delemar Highway Phase)

• Preliminary Engineering Underway

#### **Overall Project Need**

Due to existing traffic congestion and associated delays, the purpose of the proposed project is to improve traffic flow as well as reduce congestion and delays by constructing additional travel lanes. In addition, bicycles and pedestrians will be accommodated with better accessibility.



Intersection improvements will be constructed at SC 61, SC 642, and Edisto/Mikel/Farm Roads intersection. This project will also facilitate traffic to and from the new Ashley Ridge High School.

The table shown compares the 2005 Average Daily Traffic Counts (ADT) with the projected ADT for 2030. The ADT for 2030 includes the completion of other sales tax projects.

Area of Traffic on SC 165	<u>2005 ADT</u>	2030 ADT
SC 61 to SC 642	13,400	39,220
SC 642 to S-199	17,000	29,446
Rantowels Creek to SC 61	4,800	12,100*

<sup>\*</sup>ADT does not reflect school schedules or special events.

#### **Project 4: US 78 Improvements**

#### **Overall Project Description**

The proposed project is located along existing US 78 beginning in northwest Summerville at secondary road S-18-65 (W. Richardson Avenue) and continuing northwest along the existing alignment to secondary road S-18-167 in St. George. In an effort to advance the proposed improvements, the project was divided into three phases. Specific details of each phase and the proposed improvements follow:

#### **Phase 1 Project Description**

- From near S-18-167 (Sugarhill Road) in St. George to approximately 0.8 miles west of US 178, resurface and provide 4-foot paved shoulders and 6-foot grass shoulders.
- Construct 3-lane section with curb & gutter on both sides and sidewalk on one side (resident side) through Town of Dorchester.
- Length 11.47 miles.

#### Phase 1 Schedule

• Complete

#### **Phase 2 Project Description**

- From approximately 0.8 miles west of US 178 to approximately 0.5 miles west of SC 27 North, resurface and provide 4-foot paved shoulders and 6-foot grass shoulders. (approximately 3.1 miles)
- From approximately 0.5 miles west of SC 27 North to approximately 0.25 miles west of SC 173, widen from 2 to 5 lanes, and provide 4-foot paved shoulders and 6-foot grass shoulders. (approximately 2.2 miles)
- From approximately 0.25 miles west of SC 173 to approximately 0.7 miles east of S-18-630 (Campbell Thicket Road) construct a 3-lane section with 4-foot paved and 6-foot grass shoulders. (approximately 1.6 miles)



- From approximately 0.7 miles east of S-18-630 (Campbell Thicket Road) to approximately 0.5 miles west of S-22 (Orangeburg Road) resurface and provide 4-foot paved shoulders and 6-foot grass shoulders. (approximately 1.2 miles)
- Length -8.1 miles.

#### **Phase 2 Schedule**

- Environmental Document Underway
- Public Hearing 2<sup>nd</sup> Quarter 2013
- Right-of-Way Acquisition 2<sup>nd</sup> Quarter 2013

#### **Phase 3 Project Description**

- From approximately 0.5 miles west of S-18-22 to approximately 0.2 miles west of S-18-58 (Jedburg Road), widen from 2 to 5 lanes with 4-foot paved and 6-foot grass shoulders. (approximately 1.7 miles)
- From approximately 0.2 miles west of S-18-58 to S-18-165 (W. Richardson Avenue), widen from 2 to 5 lanes with curb and gutter. Four-foot paved and 6-foot grass shoulder will be used instead of curb and gutter on the side adjacent to Norfolk Southern R/R. Sidewalk will be provided only on the side away from Norfolk Southern R/R. (approximately 3.30 miles)
- Length -5.00 miles.

#### Phase 3 Schedule

- Environmental Document Underway
- Public Hearing 1<sup>st</sup> Quarter 2014
- Right-of-Way Acquisition Following Environmental Document Approval

#### **US 78/Deming Way Intersection Improvement Project Schedule**

- Design Complete
- Right-of-Way Acquisition Complete
- Ready for Construction

#### **Overall Project Need**

The purpose of the proposed project is to improve safety conditions, increase traffic capacity, and improve traffic flow.

The table shown compares the 2005 Average Daily Traffic Counts (ADT) with the projected ADT for 2030. The ADT for 2030 includes the completion of other sales tax projects.

Area of Traffic on SC 165	2005 ADT	2030 ADT
S-18-58 to Summerville	14,800	22,852
S-18-58 to SC 27	6,800	14,144
SC 27 to US 178	7,500	15,837
US 178 to St. George	5,300	10,536



#### **Project 5: Orangeburg Loop**

#### **Project Description**

Widen Road S-18-22 (Orangeburg Road) from two (2) lanes to five (5) lanes from SC 642 (Dorchester Road) to S-18-58 (Mallard Road). Widen S-18-58/S-8-16 (Mallard/Jedburg Road) from two (2) lanes to five (5) to Interstate 26. Dorchester County would carry the project to the Dorchester-Berkeley county line; the .85-mile segment from there to Interstate 26 would be the responsibility of Berkeley County.

#### **Project Schedule – (Tentative – Unfunded)**

- Complete Environment Assessment 2<sup>nd</sup> Quarter 2014
- Design Public Hearing 2<sup>nd</sup> Quarter 2014
- Begin Right-of-Way Acquisition 3<sup>rd</sup> Quarter 2014
- Begin Construction 4<sup>th</sup> Quarter 2016

#### **Project Need**

Due to existing traffic congestion and anticipated growth along the Orangeburg Road corridor, the purpose of the proposed project is to improve traffic flow as well as reduce congestion and delays by constructing additional travel lanes providing Summerville with another multi-lane connection to I-26.

The table shown compares the 2005 Average Daily Traffic Counts (ADT) with the projected ADT for 2030. The ADT for 2030 includes the completion of other sales tax projects.

Area of Traffic Data on S-18-22/S-18-58	2005 ADT	2030 ADT
S-18-22		
From SC 642 to US 17A	9,800	23,139
From US 17A to S-58	10,100	22,796
S-18-58/S-8-16		
From S-18-22 to US 78	5,600	13,933
From US 78 to I-26	7,700	23,559

#### **PUBLIC BENEFITS**

The Dorchester County Citizens Committee and subsequently Dorchester County voters identified Berlin G. Myers Parkway, SC 642 (Dorchester Road), SC 165 (Bacons Bridge Road), and US 78 as major projects to be undertaken. All four projects were included on the list of 22 projects. Orangeburg Loop has been recognized for years by the Charleston Area Transportation Committee (CHATS) as a much needed project and is now included in the Capital Improvement Plan (CIP) for Dorchester County (November 23, 2010).

These five projects, along with the other 17 projects, will improve traffic mobility, safety, economic development, and will contribute to the improvement of the quality of life for current and future citizens of Dorchester County.



#### **Traffic Studies/Traffic Volumes**

Based on the large amount of development that has occurred in recent years and the large amount of future planned development within Dorchester County and the region, Dorchester County initiated its road improvement program. Transportation Planning Studies have been completed for the planned projects and the current and projected traffic growth is shown for the five major projects.

#### **Urgency of Projects/Projected Population Growth**

Dorchester County is the fastest growing county in South Carolina. Between 2000 and 2010, the population increased from 96,413 to 136,555, an increase of 41.6%. **Table 1** shows the Dorchester County population projections calculated by South Carolina Budget and Control Board, Office of Research and Statistics, for 2015 and 2120. (The projections were based on the 2000 census and the 2007 population estimates.)

Table 1
Dorchester County Population Projections

Year	Population	% Increase from 2000 Census
2010	136,555 (census #)	41.6%
2015	139,370 (projection #)	44.6%
2020	149,300 (projection #)	54.8%

In view of the rapid growth of Dorchester County, conventional funding sources are not adequate to fund the transportation infrastructure necessary to support this growth.

#### **Resolutions of Support**

The Dorchester County Citizens Committee on June 27, 2004, unanimously agreed that these projects should be undertaken. On November 2, 2004, Dorchester County voters agreed to a 1¢ sales tax to fund these projects. This demonstrates the local commitment/support for these projects. Letters, resolutions of support, etc. were received in support for these projects from the following entities:

South Carolina Transportation Infrastructure Bank Board Meeting November 27, 2007 Meeting Minutes, Dorchester County Voters Referendum, Cooperative Intergovernmental Agreement between the Dorchester County Sales Tax Authority and the South Carolina Department of Transportation, Town of Summerville, City of North Charleston, Town of Ridgeville, Town of Harleyville, Town of St. George, Town of Reevesville, Greater Summerville Dorchester County Chamber of Commerce, Dorchester County Economic Development, and CHATS.



#### FINANCIAL PLAN

#### **Cost of Projects**

Based on preliminary estimates, the total cost of the 22 projects in the Dorchester County program, plus the Orangeburg Loop, is \$384.24 million. The 1¢ Sales Tax Referendum allows the sale of bonds to generate a maximum of \$125 million. These bond funds, combined with the previously described additional funding, yield an updated funded program amounting to \$269.40 million. Therefore, Dorchester County now has a \$114.84 million shortfall in the program, which is the basis for this updated application. Dorchester County is requesting \$114.84 million in assistance from the STIB to complete their program. This shortfall, along with the \$19 million allocated by the STIB on February 9, 2012, is 34.8% of the entire program (65.2% match). Dorchester County is requesting the financial assistance to apply to the five major projects previously described.

Table 2
Estimates for the Five (5) Major Projects

Project	Termini	Length	Cost
		(miles)	(\$millions)
1. Berlin G. Myers Parkway	SC 165 to US 17A	3.3	79.48
2. SC 642 (Dorchester Road)	S-18-199 to US 17A	5.3	39.83
3. SC 165 (Bacons Bridge Road)	Existing 4 lanes to New High School	6.5	49.99
4. US 78	S-18-65 to St. George	24.5	70.90
5. Orangeburg Loop	SC 642 to I-26	9.3	65.0
		Total	305.2

**Table 3 Funding Sources** 

Source	Amount (\$millions)	Percent
State Infrastructure Bank (Request)	\$114.84	29.9%
State Infrastructure Bank (2/2012 Allocation)	\$19.00	4.9%
Local Sales Tax Bonds	\$125.00	32.5 %
Excess Tax Revenue and Interest	\$24.00	6.3%
Miscellaneous Area Contributions	\$2.70	0.7%
Federal Guideshare	\$27.00	7.0%
Earmarks	\$8.20	2.1%
ARRA Funds	\$1.00	0.3%
ARRA Replacement Funds	\$14.66	3.8%
Safety Funds	\$3.25	0.9%
2011 Fed. Match Program	\$8.08	2.1%
2012 Fed. Match Program	\$9.61	2.5%
2013 Federal Match Program	\$1.30	.3%
Rural Guideshare	\$25.60	6.7%
Total	\$384.24	100%



#### **Schedule of Revenues and Expenditures**

Dorchester County has been collecting the sales tax and the majority of the projects are underway. Figures 2 and 3 show funding that has already been spent, the projected expenditures, and when the funding assistance will be needed from the SIB. Additionally, Figures 2 and 3 illustrate that the current Program will exhaust all of the \$125 million sales tax revenue and the other sources of funding without the program being completed. Some funding is needed now, or in the coming months, to either begin development of certain projects or continue the development of others. The funding for construction could come in subsequent years.

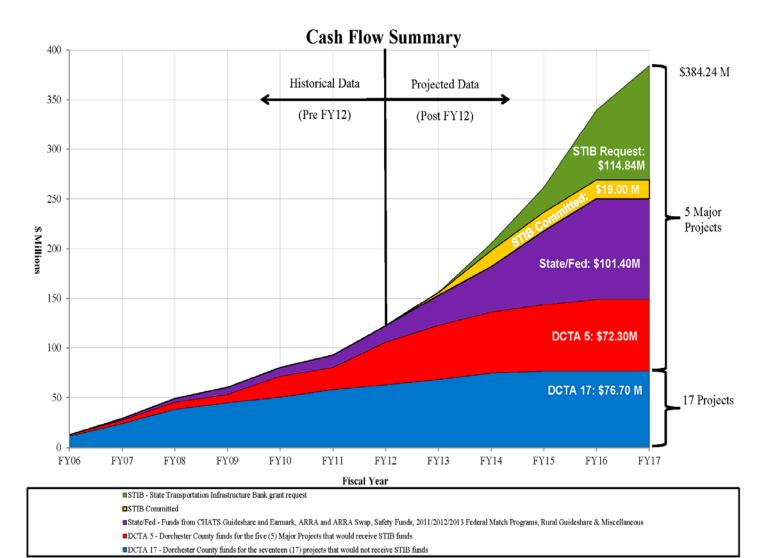


Figure 2



# Funding Source

	FY 06	FY07	FY 08		FY 10	FY 11	FY 12	FY 13	FY 14				
STIB	\$0.00		\$0.00	\$0.00		\$0.00	\$0.00	\$0.00	\$7.00	\$17.84	\$45.50	\$44.50	\$114.84
STIB 2/2012	\$0.00		\$0.00			\$0.00	\$0.00	\$3.00	\$13.50				
State/Fed	\$0.00		\$2.09			\$3.65	\$4.10	\$13.99	\$15.43				
DCTA (5)	\$1.34		\$3.68			\$1.18	\$20.55	\$11.59	\$6.86				
DCTA (17)	\$11.57	\$12.52	\$14.33		\$5.64	\$7.58	\$4.80	\$5.25	\$6.51				
Total	\$12.91		\$20.10		l	\$12.41	\$29.45	\$33.83	\$49.30				l

# Project Requirements

	FY 06	FY07	FY 08	FY 09	FY 10	FY 11	FY 12	FY 13	FY 14	FY 15	FY 16	FY 17	Total
5 Major	\$1.34	\$3.26	\$4.83	\$4.21	\$14.04	\$4.83	\$24.41	\$28.54	\$42.79	\$54.42	\$78.03	\$44.50	\$305.20
17 Minor	\$11.57	\$13.03	\$15.27	\$7.00	\$5.79	\$7.58	\$5.04	\$5.29	\$6.51	\$1.96	\$0.00	\$0.00	\$79.04
Total	\$12.91	\$16.29	\$20.10	\$11.21	\$19.83	\$12.41	\$29.45	\$33.83	\$49.30	\$56.38	\$78.03	\$44.50	\$384.24

# DCTA Funds

	FY 06	FY07	FY 08	FY 09	FY 10	FY 11	FY 12	FY 13	FY 14	FY 15	FY 16	FY 17
DCTA funds	\$12.91	\$14.65	\$18.01	\$7.79	\$18.23	\$8.76	\$25.35	\$16.84	\$13.37	\$7.56	\$5.53	\$0.00
Cumulative	\$12.91	\$27.56	\$45.57	\$53.36	\$71.59	\$80.35	\$105.70	\$122.54	\$135.91	\$143.47	\$149.00	\$149.00

## Figure 3



#### **Project Priorities**

Priorities for receiving STIB funding for the five major projects are established based on "keeping the pump primed" so that a funding shortfall would not occur and result in a project being inactivated. So far DCTA has been able to keep all of their projects moving forward simultaneously, thanks primarily to the assistance of the SCDOT in securing additional funding.

On February 9, 2012, the STIB approved financial assistance of \$19 million for Dorchester County. The financial assistance was allocated to the projects as follows:

- \$13 Million Widening of SC 165 from two lanes to five lanes from Carolinian to Ashley Ridge High School (SC 165 Delemar Highway Phase)
- \$4 Million U.S. Highway 78 Phase 3 Right-of-Way
- \$750,000 U.S. Highway 78 and Deming Way Intersection Improvement
- \$1.25 Million Orangeburg Road and Butternut Intersection Improvement (near Pinewood Prep.)

This financial assistance from the STIB allowed three of the four Dorchester County Projects described in Table 4: Funding Priorities to continue moving forward and a reprioritization of the remaining funding requirements. The Berlin Myers Parkway Phase 3 construction funding did not receive any allocation and is now the number 1 funding priority. **Table 4** depicts these revised funding priorities that would keep all of the five major projects moving forward to their completion:

Table 4
Funding Priorities

	Funding		
Project	Amount	When Needed	
Project 1: Berlin Myers Parkway Phase 3	\$30 Million	1 <sup>st</sup> Quarter 2014	
Project 4: US 78 Improvements Phase 3	\$21.09 Million	3 <sup>rd</sup> Quarter 2013	
Right-of-Way Acquisition	Funded	2 <sup>nd</sup> Quarter 2013	
US 78/Deming Way Inter. Improvement	Funded	1 <sup>st</sup> Quarter 2013	
Project 5: Orangeburg Loop Improvements	\$63.75 Million	1 <sup>st</sup> Quarter 2013	
Orangeburg Rd./Butternut Rd. Inter. Imp.	Funded	1 <sup>st</sup> Quarter 2013	
Project 3: SC 165 (Bacons Bridge Road Phase)	Funded		
SC 165 ( Delemar Highway Phase)*	Funded	4 <sup>th</sup> Quarter 2012	
Project 2: SC 642 Improvements	Funded		
Total	\$114.84 Million		
*Segment to new Ashley Ridge High School			

#### PROJECT APPROACH

Since Dorchester County passed the 1¢ sales tax on November 2, 2004 and begun collecting revenues, preliminary engineering has begun on all the 22 projects listed in the bond referendum. Most of the smaller projects have already been completed. No preliminary engineering has begun on the Orangeburg Loop project as described in this application. Each project will include preliminary engineering/environmental, right-of-way acquisition, and construction.



#### **Project Schedule**

The estimated time frame for completion of each major activity for the 5 major projects is shown in **Table 5.** 

Table 5
Project Completion Schedule

Project Co	ompletion Schedule	
Project/Activity	Start	End
Project 1: Berlin G. Myers Parkway		
Preliminary Engineering/Environmental		Complete
Right-of-Way		Complete
Construction	Waiting on Permits (Add. Funding Needed)	Complete
Construction	watting on Fermits (Add. Funding Needed)	
Project 2: SC 642		
Preliminary Engineering/Environmental		Complete
Right-of-Way		Complete
Construction	Underway	November 2013
Project 3: SC 165 (Bacons Bridge Road)		
Preliminary Engineering/Environmental		Complete
Right-of-Way		Complete
Construction	Underway	2 <sup>nd</sup> Quarter 2015
	Chaol may	2 Quarter 2013
Project 3: SC 165 (Delemar Highway)*		and a
Preliminary Engineering/Environmental	Underway	2 <sup>nd</sup> Quarter 2014
Right-of-Way	2 <sup>nd</sup> Quarter 2014	2 <sup>nd</sup> Quarter 2115
Construction	2 <sup>nd</sup> Quarter 2015	2 <sup>nd</sup> Quarter 2017
*Segment to new Ashley Ridge High School		
Project 4: US 78 Phase 1		
Preliminary Engineering/Environmental		Complete
Right-of-Way		Complete
Construction		Complete
Project 4: US 78 Phase 2		_
Preliminary Engineering/Environmental	Underway	2 <sup>nd</sup> Quarter 2013
Right-of-Way	2 <sup>nd</sup> Quarter 2013	2 <sup>nd</sup> Quarter 2014
Construction	2 <sup>nd</sup> Quarter 2014	3 <sup>rd</sup> Quarter 2016
Desirat 4. US 70 Dhan 2		
Project 4: US 78 Phase 3 Preliminary Engineering/Environmental	Undomisor	1 <sup>st</sup> Quarter 2013
	Underway 1 <sup>st</sup> Quarter 2014	1 <sup>st</sup> Quarter 2015
Right-of-Way Construction		3 <sup>rd</sup> Quarter 2017
Construction	1 <sup>st</sup> Quarter 2015 (Unfunded)	3 - Quarter 2017
Project 4A: US 78/Deming Way Int. Improvement		
Preliminary Engineering/Environmental		Complete
Right-of-Way		Complete
Construction	1 <sup>st</sup> Quarter 2013	3 <sup>rd</sup> Quarter 2013
Project 5: Orangeburg Loop		
Preliminary Engineering/Environmental	1 <sup>st</sup> Quarter 2013 (Unfunded)	1st Quarter 2015
Right-of-Way	1 <sup>st</sup> Quarter 2015 (Unfunded)	4 <sup>th</sup> Quarter 2016
Construction	4 <sup>th</sup> Quarter 2016 (Unfunded)	4 <sup>th</sup> Quarter 2019
Project 5A: Orangeburg Rd./Butternut Rd. Int. Imp.		1
Preliminary Engineering/Environmental	1 <sup>st</sup> Quarter 2013	1 <sup>st</sup> Quarter 2014
Right-of-Way	1 Quarter 2013 1 <sup>st</sup> Quarter 2014	3 <sup>rd</sup> Quarter 2014
Construction	3 <sup>rd</sup> Quarter 2014	2 <sup>nd</sup> Quarter 2015
Construction	5 Quarter 2014	2 Quarter 2015

Construction 3<sup>rd</sup> Quarter 2014 2<sup>nd</sup> Q

Note: "Unfunded" means STIB funds not yet allocated or other funds (yet to be identified) are needed to continue project.



#### Current Project Status for the 5 major projects

All projects are being developed in compliance with the Federal National Environmental Policy Act of 1969 as amended, so they can remain eligible for Federal Funding.

#### Project 1: Berlin G. Myers Parkway

- Right-of-Way Acquisition Complete
- Waiting on USACE permit and FEMA approval (Additional Funding Needed)

#### Project 2: SC 642

• Construction Underway

#### **Project 3: SC 165 (Bacons Bridge Road Phase)**

• Construction Underway

#### Project 3: SC 165 (Delemar Road Phase) (Segment to new Ashley Ridge High School)

- Preliminary Engineering Underway
- Right-of-Way Acquisition Begin 2<sup>nd</sup> Quarter 2014
- Construction Begin 2<sup>nd</sup> Quarter 2015

#### Project 4: US 78 Phase 1

• Construction complete

#### Project 4: US 78 Phase 2

- Preliminary Engineering Underway
- Right-of-Way Acquisition Begin 2<sup>nd</sup> Quarter 2013
- Construction Begin 2<sup>nd</sup> Quarter 2014

#### Project 4: US 78 Phase 3

- Preliminary Engineering Underway
- Right-of-Way Acquisition Begin 1<sup>st</sup> Quarter 2014
- Construction Begin 1<sup>st</sup> Quarter 2015 (Unfunded)

#### **Project 4A: US 78/Deming Way Intersection Improvement**

- Right-of-Way Acquisition Complete
- Construction Begin 1<sup>st</sup> Quarter 2013

#### **Project 5: Orangeburg Loop**

• Preliminary Engineering (Unfunded)

#### Project 5A: Orangeburg Road/Butternut Road Intersection Improvement

- Preliminary Engineering Begin 1<sup>st</sup> Quarter 2013
- Right-of-Way Acquisition Begin 1<sup>st</sup> Quarter 2014
- Construction Begin 3<sup>rd</sup> Quarter 2014



#### **UPDATE III**

**Application to the** 

South Carolina Transportation Infrastructure Bank

SUBMITTED BY:
DORCHESTER COUNTY
SOUTH CAROLINA

**NOVEMBER 20, 2006** 

Update I April 27, 2011

Update II November 11, 2011

**February 1, 2013** 



#### TABLE OF CONTENTS

BACKGROUND	2
DESCRIPTION OF PROJECTS	4
Project 1: Berlin G. Myers Parkway.  Project 2: SC 642.  Project 3: SC 165.  Project 4: US 78.  Project 5: Orangeburg Loop.	9 11 13 15 18
PUBLIC BENEFIT	20
Traffic Studies/Traffic Volumes Urgency of Projects/Projected Population Growth Resolutions of Support	20 22 23
FINANCIAL PLAN	24
Cost of Projects Assistance Requested. Local Funding Sources. Type of Assistance Requested. Schedule of Revenues and Expenditures Project Useful Life. Project Maintenance. Project Priorities.	24 25 25 25 25 28 28 28
PROJECT APPROACH	29
Project Schedule Current Project Status Potential Obstacles. Responsible Entity	29 32 33 33
APPENDIX	34



## UPDATE III DORCHESTER COUNTY APPLICATION FOR FINANCIAL ASSISTANCE FROM THE

#### SOUTH CAROLINA TRANSPORTATION INFRASTRUCTURE BANK (STIB)

Dorchester County is updating its application for financial assistance to construct and improve transportation facilities throughout Dorchester County as specified in *Local Question Number 1* on the November 2, 2004 Dorchester County ballot.

#### **BACKGROUND**

November 20, 2006, Dorchester County submitted an application for funding to the STIB. January 26, 2007, the STIB Board visited Dorchester County to view the proposed projects. November 27, 2007, Dorchester County made their formal presentation to the STIB and was approved for grant funding in the amount of \$213.2 million, subject to availability of new funds to the STIB. (See minutes of STIB meeting in Appendix A.) After securing additional sources of funding, April 27, 2011, Dorchester County submitted an updated application with a \$79.2 million reduction in the original grant request with a revised shortfall of \$134 million in the program. Again after securing additional sources of funding, November 11, 2011, Dorchester County submitted an updated application with an \$83.8 million reduction in the original request with a revised shortfall of \$129.4 in the program.

In early 2004 Dorchester County officials and concerned citizens recognized the need to improve transportation in Dorchester County. In May 2004, the Dorchester County Citizens Committee was appointed to study needed transportation improvements and establish highway construction and maintenance requirements for roads, except interstate routes, in Dorchester County. The membership of the committee was established by the Dorchester County Council and mayors of towns and cities within the county. The membership was composed of one member from each district and one member from each town and city.

At the June 27, 2004 meeting, the committee unanimously agreed upon a list of 22 identified road projects to be undertaken at an estimated cost of \$163.1 million dollars. This list of projects, along with a 1¢ proposed sales tax increase, was presented to the Dorchester County voters as *Local Question Number 1* on the November 2, 2004, Dorchester County ballot. The question was approved by the voters.

Since the 1¢ sales tax referendum passed in November 2004, Dorchester County established the Dorchester County Sales Tax Transportation Authority (DCTA) and this group began executing the development, design and construction of the 22 projects. During this process the DCTA partnered with the South Carolina Department of Transportation (SCDOT) in the development of an Intergovernmental Agreement (IGA) since a majority of the projects involved improvements to state owned roads. The IGA was signed on June 29, 2006 between the SCDOT and the DCTA.

Since early 2005, the DCTA and the design team have been diligently working on all 22 projects. During the project development process, detailed studies have been performed and show that some of the 22 projects, as originally scoped, will not provide acceptable results. Due to increased traffic projections, design modifications, construction escalation, and required mitigation, the estimated cost to complete the 22 projects on the list is now \$384.24 million,



which creates a significant shortfall in funding. The 1¢ Sales Tax referendum allowed the sale of bonds to generate a maximum of \$125 million for the Dorchester County Sales Tax Transportation Authority Road Improvement Program (Program).

Since the original funding request from the STIB, through the efforts of Dorchester County, in cooperation with the SCDOT the following additional sources of funding have been allotted to the Program:

Federal Guideshare (CHATS)\$27.00 million	on
Federal Guideshare (BCDCOG) (committed)\$ 5.60 milli	on
Earmark	on
ARRA Funds\$ 1.00 million	on
ARRA Swap Funds\$14.66 million	on
Safety Funds	on
2011 Federal Match Program	on
2012 Federal Match Program	on
Miscellaneous Area Contributions	on
Interest & Additional Tax Collection	on
2013 Federal Match Program	on
STIB Allocation	on

It is anticipated that BCDCOG Rural Guideshare Funding will be available to the Program in the amount of an additional \$20 million.

The 1¢ Sales Tax proceeds combined with the above described additional funding, yields an updated funded program amounting to \$269.4 million. Therefore, Dorchester County now has a \$114.84 million shortfall in the program, which is the basis for this application update.

As previously stated, since the original application of November 20, 2006, Dorchester County has diligently been working on their Program and pursuing additional sources of funding wherever possible. This effort demonstrates the local commitment to these projects, and the additional funding secured results in a \$98.36 million reduction in the original grant request from the STIB.

The following pages describe the projects, update the project statuses, update cost estimates, demonstrate current financing assumptions, and demonstrate program approach.

#### **CONTACT PERSON**

Mr. Jason Ward Dorchester County Administrator 201 Johnson Street St. George, South Carolina 29477

Phone: (843) 832-0100 Fax: (843) 563-0137

Email: wardj@dorchestercounty.net



#### DESCRIPTION OF PROJECTS/ BRIEF STATUS

The Dorchester County Citizens Committee on June 27, 2004, unanimously agreed upon the following list of 22 projects to be undertaken. On November 2, 2004, Dorchester County voters agreed to a 1¢ sales tax to fund this list of 22 projects:

- 1. Complete construction of Berlin G. Myers Parkway from SC 165 to US 17A. Status: Right-of-way acquired; construction plans and specifications completed; waiting on FEMA approval and U.S. Army Corps of Engineers permit.
- 2. Apply required safety design, construct 6.6 miles, three (3) lane-passing lanes in sections and improve intersections at Jedburg (Road S-18-58) and Deming Way Road (S-18-789) on US 78 from SC 165 to beginning of four (4) lane section in St. George. Total length 24.59 miles.

Status: Phase 1: From near S-18-167 (Sugarhill Road) in St. George to approximately 0.8 miles west of US 178 (11.47 miles)-Under Construction.

Phase 2: From approximately 0.8 miles west of US 178 to near S-22 (Orangeburg Road) (8.2 miles)-Environmental Assessment (EA) Document and Right-of-Way Plans being prepared.

Phase 3: From near S-22 (Orangeburg Road) to near S-165 (W. Richardson Ave.) (5.00 miles)-Environmental Assessment (EA) document and Right-of-Way Plans being prepared.

3. Widen existing two (2) lane section of four (4) lanes with left and right turn lane on SC 642 (Dorchester Road) from Oakbrook just west of Road S-18-199 to US 17A. Total length 5.3 miles.

**Status: Under construction.** 

4. Widen existing 24-foot pavement to 28 feet and resurface US 178 from US- 78 to the Orangeburg County Line. Total length 15.2 miles.

**Status: Complete** 

5. Widen existing 24-foot pavement to 28 feet and resurface US 15, from Grover to the Colleton County Line. Total length 3.4 miles.

**Status: Complete** 

6. Widen existing 20-foot pavement to 24 feet and resurface Road S-18-13, Central Avenue, including intersection improvements at Road S-18-59 (Parsons Road) and replacement of Brick Arch Culvert and realignment of roadway at Road S-18-215. Total length 6.7 miles.

**Status: Complete** 

7. Improve intersection of Road S-18-339 (Gahagan Road) and SC165-Berlin G. Myers Parkway.

**Status: Complete** 



- 8. Widen Road S-18-22, Orangeburg Road from existing 20-foot pavement to 24-foot pavement and resurface from SC 642 (Dorchester Road) to Berkeley County line. Include intersection improvements at Road S-18-35. Total length 9.39 miles. **Status: Complete**
- 9. Resurface street and roads in and adjacent to the Town of Harleyville and repave and reconstruct deteriorated sections of concrete sidewalk to ADA Standards. Resurfacing 9.11 miles; sidewalk rehabilitation 1.74 miles.

**Status: Complete** 

10. Resurface streets in the Town of Ridgeville and remove existing asphalt sidewalks and construct sidewalks to ADA Standards. Sidewalks -1.63 miles; resurfacing – 2.79 miles.

**Status: Complete** 

11. Resurface streets and roads in and adjacent to the Town of St. George. Total length 6.18 miles.

**Status: Complete** 

12. Extend Old Fort Road (S-18-662) from Old Fort Estates to Ladson Road (S-18-230). Length 1.2 miles.

**Status: Complete** 

13. Traffic Study and intersection improvements on SC 642 (Dorchester Road) at Robert Bosch Plant.

**Status: Complete** 

14. Pave 260 miles of County and State (SCDOT) dirt roads.

**Status: Under Construction** 

15. Resurface and improve 0.93 miles of Industrial Road (S-18-194) and S-18-84. Total length 9.40 miles.

**Status: Complete** 

16. Resurface and widen SC 453 at intersection of Interstate 26 from Circle Cement Plant to S-18-50.

**Status: Complete** 

17. Future Drive from American LaFrance to Westcott.

**Status: Complete** 

- 18. Old Fort Road Oakbrook Elementary School to Palmetto Commerce Parkway. **Status: Removed from Program**
- 19. Patriots Blvd. from Appian Way to Wescott.

**Status: Complete** 



20. Widen SC 165 (Bacons Bridge Road) from two (2) lanes to four (4) lanes with center turning lanes from end of 4-lane section to SC 61. Includes intersection alignment at Mikel Drive (S-18-505) and Edisto Drive (S-18-260). Length 4.0 miles.

**Status: Under construction.** 

21. Lincoln Blvd. from SC 642 (Dorchester Road) to Road S-18-62 (Ashley Phosphate Road).

**Status: Complete** 

22. Intersection improvements on SC 642 (Dorchester Road) at Indigo Fields Subdivision.

**Status: Complete** 

In the original STIB Application of November 20, 2006, and approved November 27, 2007, financial assistance was requested to enable five (5) of the major projects to be constructed. Since that time, in an effort to keep the projects progressing, additional sources of funding were secured, scope reductions were implemented, and funding was reallocated between projects. Following are the five (5) projects, their current descriptions, and current cost estimates.

- 1. Complete construction of Berlin G. Myers Parkway from SC 165 to US 17A. Length: 3.3 miles; cost: \$79.48 million.
- 2. Widen SC 642 (Dorchester Road) from two (2) lanes to five (5) lanes from Oakbrook just west of Road S-18-199 (Trolley Road) to US 17A.

  Length: 5.3 miles; cost: \$39.83 million. (Scope of project was reduced.)
- 3. Widen SC 165 (Bacons Bridge Road) from two (2) lanes to five (5) lanes from end of the existing four (4) lane section to new Ashley Ridge High School. Total Length: 6.5 miles; cost: \$49.99 million. (From existing 4-lane section to SC 61: Length: 4.0 miles; cost: \$36.99 million) (From SC 61 to new Ashley Ridge High School: Length: 2.5 miles; cost: \$13.0 million)
- 4. Widen US 78 from two (2) lanes to five (5) lanes in certain sections and apply required safety design from S-65 (W. Richardson Avenue) in Summerville to the beginning of the existing four (4) lane section in St. George.

Total Length: 24.67 miles; cost: \$70.90 million.

(Phase 1: Length: 11.47 miles; cost: \$11.70 million) (Phase 2: Length: 8.20 miles; cost: \$24.80 million)

(Phase 3: Length: 5.00 miles; cost: \$34.40 million)

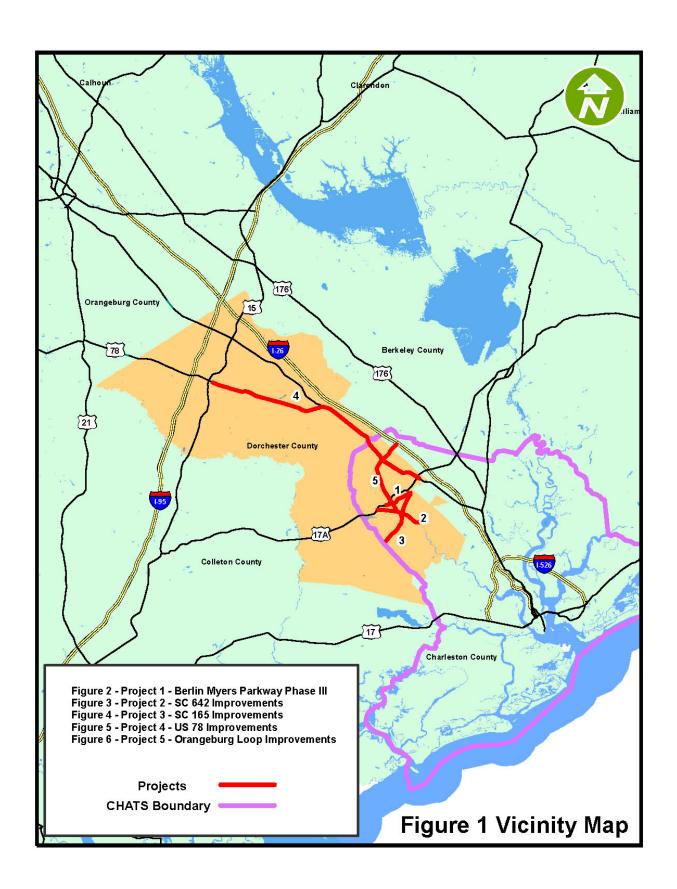
5. Orangeburg Loop: Widen Road S-18-22 (Orangeburg Road) from two (2) lanes to five (5) lanes from SC 642 (Dorchester Road) to S-18-58; widen S-18-58/S-8-16 from two (2) lanes to five (5) lanes to I-26. Length: 9.3 miles; cost \$65.0 million.



Four of the five projects, although with minor scope variations, were included on the list from the Dorchester County Citizens Committee and subsequently approved by the Dorchester County voters on November 2, 2004. The fifth project, Orangeburg Loop, is included in the Capital Improvement Plan (CIP) for Dorchester County (November 23, 2010).

These five (5) projects are shown in **Figure 1**.







#### Project 1: Berlin G. Myers Parkway Extension

#### **Project Description**

The completion of the Berlin G. Myers Parkway is from SC 165 to US 17A. This will be the third and final phase of the Berlin G. Myers Parkway project to provide a limited access roadway from Interstate 26 to the southwest side of Summerville. There will be at-grade intersections at Luden Road, Greenwave Boulevard, US 17A and Orangeburg Road. There will be a single point urban interchange (SPUI) at SC 165 (E. Carolina Avenue). The design for the major portion of the project will consist of two (2) travel lanes in each direction with curb and gutter. The median will be 14 feet wide, consisting of a 2-foot curb and gutter on each side and a 10-foot wide planted section in the middle.

#### **Project Schedule**

- Final Environmental Assessment approved May 31, 2006
- Right-of-Way Acquisition Complete
- Final Roadway and Bridge Design Complete
- Design Revisions Underway for Mitigating Floodplain Impacts
- FEMA Approval and USACE Permit Required

#### **Project Need**

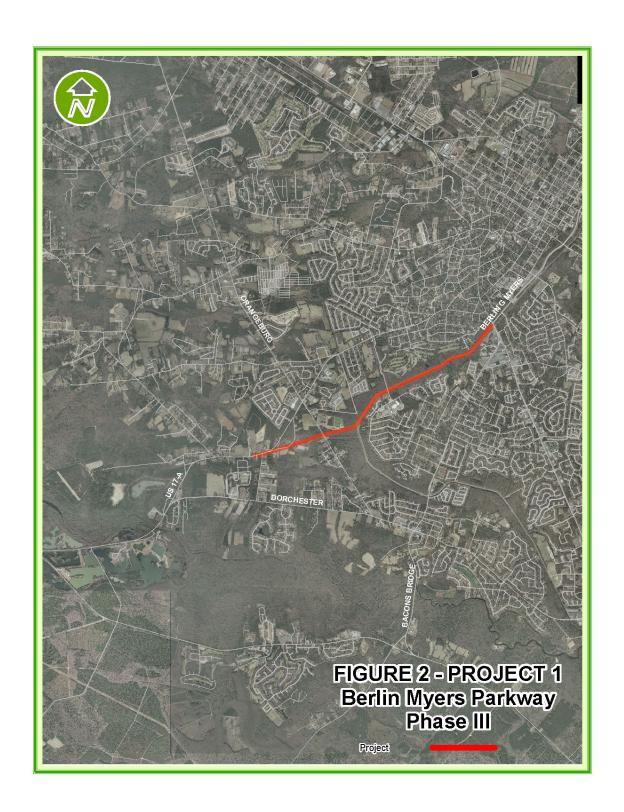
The Berlin G. Myers Parkway project was developed to be a limited access roadway from Interstate 26 to the southwest side of Summerville and to relieve traffic congestion on various transportation facilities in the Summerville area, primarily US 17A and SC 165 (Bacons Bridge Road). Although intended to principally serve through traffic, growth in the region has resulted in additional needs. An additional role of the project will now be to serve local traffic, providing a safer and quicker access to Interstate 26.

The table shows the projected Average Daily Traffic Counts (ADT) for the design year 2030.

Area of Projected Traffic on Parkway	<u>2030 ADT</u>
E. Carolina Ave. to Luden Road	28,700
Luden Road to Orangeburg Road	18,100
Orangeburg Road to US 17A	13,900

The location of Project 1: Berlin G. Myers Parkway Extension is shown in Figure 2.







#### PROJECT 2: SC 642 (Dorchester Road) Improvements

#### **Project Description (Scope was reduced from November 20, 2006 STIB Application)**

- Realign SC 642 at US 17A to improve intersection
- Widen from 2 to 5 lanes with 4-foot paved and 6-foot grass shoulders from US 17A to Oak Drive
- Widen from 2 to 5 lanes with curb and gutter and 10-foot multi-use path on the north side from Oak Drive to near S-199 (Trolley Road)
- Widen culvert at Sawmill Branch

#### **Project Schedule**

- Bids received on March 15, 2011
- Began Construction June 2011

#### **Project Need**

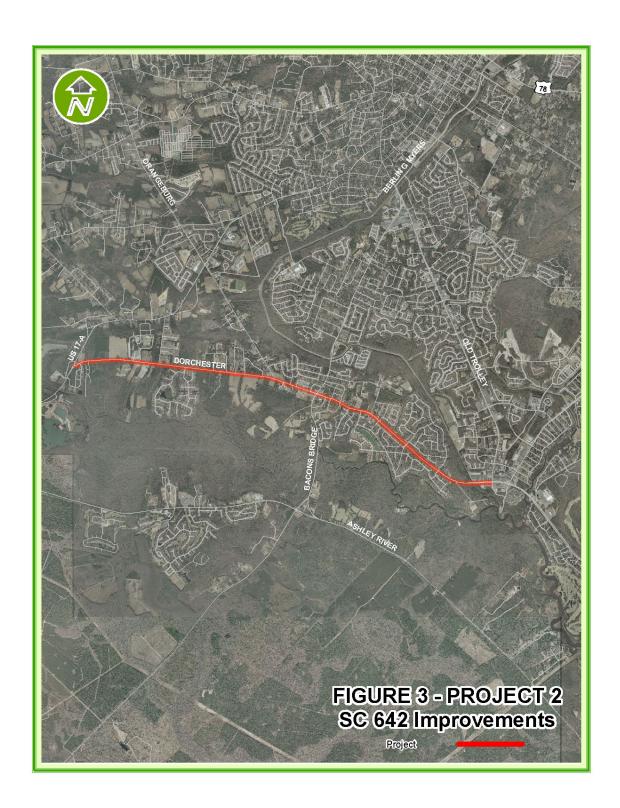
Due to existing traffic congestion and associated delays, the purpose of the proposed project is to improve traffic flow as well as reduce congestion and delays by constructing additional travel lanes. In addition, bicycles and pedestrians will be accommodated with better accessibility. Intersection improvements will be constructed at US 17A, SC 165 (Bacons Bridge Road), and S-18-22 (Orangeburg Road).

The table shown compares the 2005 Average Daily Traffic Counts (ADT) with the projected ADT for 2030. The ADT for 2030 includes the completion of other sales tax projects.

Area of Traffic Data on SC 642	2005 ADT	2030 ADT
US 17 to S-18-22	6,800	18,244
S-18-22 to SC 165	17,300	40,421
SC 165 to S-18-199	23,000	49,144

The location of Project 2: SC 642 (Dorchester Road) Improvements is shown in **Figure 3.** 







### Project 3: SC 165 (Bacons Bridge Road) Improvements

### **Project Description**

Widen of SC 165 (Bacons Bridge Road) from two (2) lanes to five (5) lanes from the end of the existing four (4) lane section near secondary road S-18-199 (Trolley Road) to the new Ashley Ridge High School south of SC 61 (Ashley River Road). Total Length: 6.5 miles.

(Bacons Bridge Road Phase: Widening to 5 lanes from existing 4-lane section to SC 61: Length: 4.0 miles)

(Delemar Highway Phase: Widening to 5 lanes from SC 61 to new High School: Length: 2.5 miles)

SC 165 (Bacons Bridge Road) was in the original Referendum as Project 20. The Delemar Highway Phase was added in order to widen SC 165 to the new Ashley Ridge High School.

### **Project Schedule SC 165 (Bacons Bridge Road Phase)**

- Bids received on August 21, 2012
- Began Construction October 2012

### **Project Schedule SC 165 (Delemar Highway Phase)**

• Preliminary Engineering Underway

### **Project Need**

Due to existing traffic congestion and associated delays, the purpose of the proposed project is to improve traffic flow as well as reduce congestion and delays by constructing additional travel lanes. In addition, bicycles and pedestrians will be accommodated with better accessibility. Intersection improvements will be constructed at SC 61, SC 642, and Edisto/Mikel/Farm Roads intersection. This project will also facilitate traffic to and from the new Ashley Ridge High School.

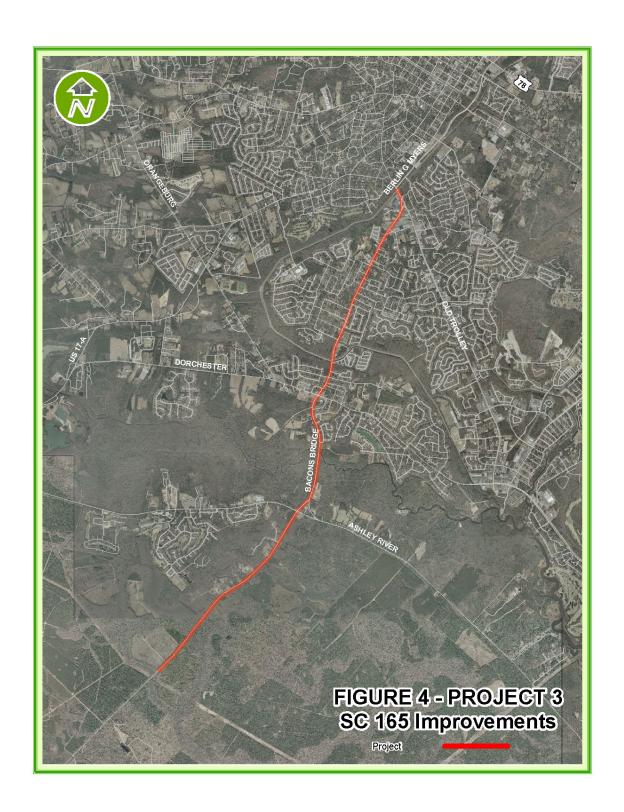
The table shown compares the 2005 Average Daily Traffic Counts (ADT) with the projected ADT for 2030. The ADT for 2030 includes the completion of other sales tax projects.

Area of Traffic on SC 165	2005 ADT	2030 ADT
SC 61 to SC 642	13,400	39,220
SC 642 to S-199	17,000	29,446
Rantowels Creek to SC 61	4,800	12,100*

<sup>\*</sup>ADT does not reflect school schedules or special events.

The location of Project 3: SC 165 (Bacons Bridge Road) Improvements is shown in Figure 4.







### **Project 4: US 78 Improvements**

### **Overall Project Description**

The proposed project is located along existing US 78 beginning in northwest Summerville at secondary road S-18-65 (W. Richardson Avenue) and continuing northwest along the existing alignment to secondary road S-18-167 in St. George. In an effort to advance the proposed improvements, the project was divided into three phases. Specific details of each phase and the proposed improvements follow:

### **Phase 1 Project Description**

- From near S-18-167 (Sugarhill Road) in St. George to approximately 0.8 miles west of US 178, resurface and provide 4-foot paved shoulders and 6-foot grass shoulders.
- Construct 3-lane section with curb & gutter on both sides and sidewalk on one side (resident side) through Town of Dorchester.
- Length 11.47 miles.

### **Phase 1 Project Schedule**

Complete

### **Phase 2 Project Description**

- From approximately 0.8 miles west of US 178 to approximately 0.5 miles west of SC 27 North, resurface and provide 4-foot paved shoulders and 6-foot grass shoulders. (approximately 3.1 miles)
- From approximately 0.5 miles west of SC 27 North to approximately 0.25 miles west of SC 173, widen from 2 to 5 lanes, and provide 4-foot paved shoulders and 6-foot grass shoulders. (approximately 2.2 miles)
- From approximately 0.25 miles west of SC 173 to approximately 0.7 miles east of S-18-630 (Campbell Thicket Road) construct a 3-lane section with 4-foot paved and 6-foot grass shoulders. (approximately 1.6 miles)
- From approximately 0.7 miles east of S-18-630 (Campbell Thicket Road) to approximately 0.5 miles from S-22 (Orangeburg Road) resurface and provide 4-foot paved shoulders and 6-foot grass shoulders. (approximately 1.2 miles)
- Length 8.1 miles.

### **Phase 2 Project Schedule**

- Environmental Document Underway
- Public Hearing 2<sup>nd</sup> Quarter 2013
- Right-of-Way Acquisition 2<sup>nd</sup> Quarter 2013
- Construction 1<sup>st</sup> Quarter 2014



### **Phase 3 Project Description**

- From approximately 0.5 miles west of S-18-22 to approximately 0.2 miles west of S-18-58 (Jedburg Road), widen from 2 to 5 lanes with 4-foot paved and 6-foot grass shoulders. (approximately 1.7 miles)
- From approximately 0.2 miles west of S-18-58 to S-18-165 (W. Richardson Avenue), widen from 2 to 5 lanes with curb and gutter. Four-foot paved and 6-foot grass shoulder will be used instead of curb and gutter on the side adjacent to Norfolk Southern R/R. Sidewalk will be provided only on the side away from Norfolk Southern R/R. (approximately 3.30 miles)
- US 78/Deming Way Intersection Improvement
- Length -5.00 miles.

### **Phase 3 Project Schedule**

- Environmental Document Underway
- Public Hearing 1st Quarter 2014
- Right-of-Way Acquisition Following Environmental Document Approval

### **US 78/Deming Way Intersection Improvement Project Schedule**

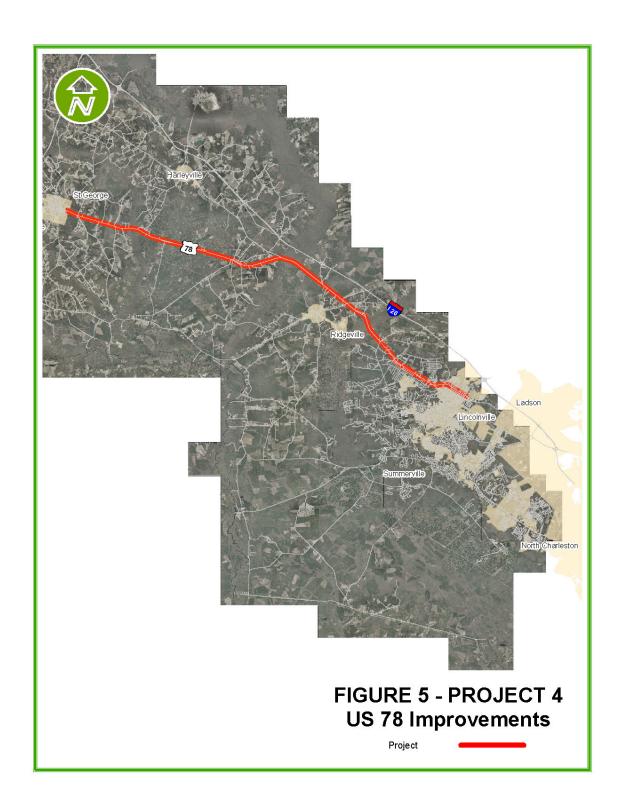
- Design Complete
- Right-of-Way Acquisition Complete
- Ready for Construction

### **Overall Project Need**

The purpose of the proposed project is to improve safety conditions, increase traffic capacity, and improve traffic flow.

The location of Project 4: US 78 Improvements is shown in **Figure 5.** 







### **Project 5: Orangeburg Loop**

### **Project Description**

- Widen Road S-18-22 (Orangeburg Road) from two (2) lanes to five (5) lanes from SC 642 (Dorchester Road) to S-18-58 (Mallard Road). Widen S-18-58/S-8-16 (Mallard/Jedburg Road) from two (2) lanes to five (5) to Interstate 26. Dorchester County would carry the project to the Dorchester-Berkeley county line; the .85-mile segment from there to Interstate 26 would be the responsibility of Berkeley County.
- Orangeburg Road/Butternut Intersection Improvement Project

### Orangeburg Loop Overall Project Schedule – (Tentative – Unfunded)

- Complete Environment Assessment 2<sup>nd</sup> Quarter 2014
- Design Public Hearing 2<sup>nd</sup> Quarter 2014
- Begin Right-of-Way Acquisition 3<sup>rd</sup> Quarter 2014
- Begin Construction 4<sup>th</sup> Quarter 2015

### Orangeburg Road/Butternut Road Intersection Improvement Project Schedule

• Ready To Begin Design

### **Project Need**

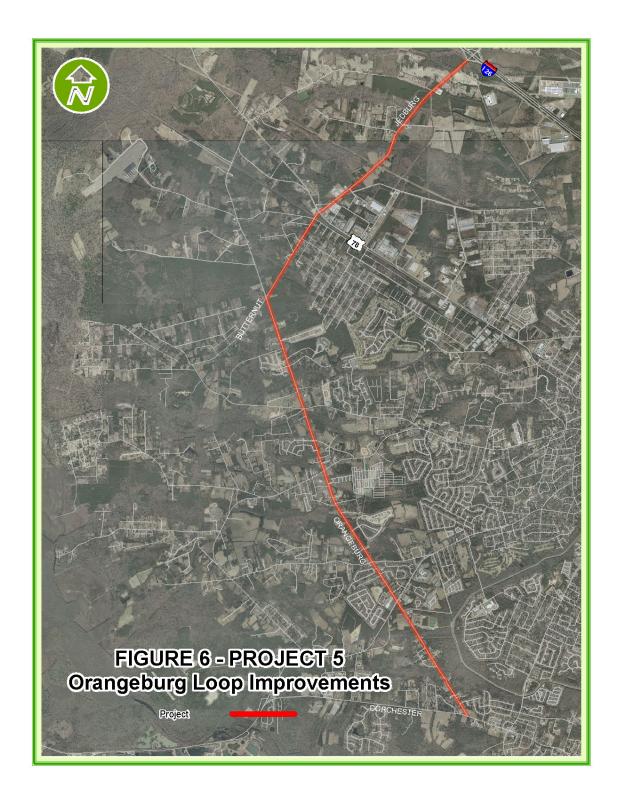
Due to existing traffic congestion and anticipated growth along the Orangeburg Road corridor, the purpose of the proposed project is to improve traffic flow as well as reduce congestion and delays by constructing additional travel lanes providing Summerville with another multi-lane connection to I-26.

The table shown compares the 2005 Average Daily Traffic Counts (ADT) with the projected ADT for 2030. The ADT for 2030 includes the completion of other sales tax projects.

Area of Traffic Data on S-18-22/S-18-58	2005 ADT	2030 ADT
S-18-22		
From SC 642 to US 17A	9,800	23,139
From US 17A to S-58	10,100	22,796
S-18-58/S-8-16		
From S-18-22 to US 78	5,600	13,933
From US 78 to I-26	7,700	23,559



The location of Project 5: Orangeburg Loop is shown in Figure 6.





### **PUBLIC BENEFITS**

The Dorchester County Citizens Committee and subsequently Dorchester County voters identified Berlin G. Myers Parkway, SC 642 (Dorchester Road), SC 165 (Bacons Bridge Road), and US 78 as major projects to be undertaken. All four projects were included on the list of 22 projects. Orangeburg Loop has been recognized for years by the Charleston Area Transportation Committee (CHATS) as a much needed project and is now included in the Capital Improvement Plan (CIP) for Dorchester County (November 23, 2010).

These five projects, along with the other 17 projects, will improve traffic mobility, safety, economic development, and will contribute to the improvement of the quality of life for current and future citizens of Dorchester County.

### Traffic Studies/Traffic Volumes

Based on the large amount of development that has occurred in recent years and the large amount of future planned development within Dorchester County and the region, Dorchester County initiated its road improvement program. Transportation Planning Studies have been completed for the planned projects and the current and projected traffic growth is shown in **Table 1** for the five major projects.



Table 1 Current and Projected Traffic Volumes for the Five Major Projects

Route	Segment	SCDOT Station #	SCDOT 2005 AADT	Projected 2030 Volume
Project 1: Berlin		State of the	11112	, 0101110
G. Myers Parkway				
Berlin G. Myers	E. Carolina Ave. to	N/A	N/A	28,700
Parkway	Luden Road			,
Berlin G. Myers	Luden Road to	N/A	N/A	18,100
Parkway	Orangeburg Road			·
Berlin G. Myers	Orangeburg Road to	N/A		13,900
Parkway	US 17A			
Project 2: SC 642				
SC 642	US 17A to S-18-22	165	6,800	18,244
SC 642	S-18-22 to SC 165	167	17,300	40,421
SC 642	SC 165 to S-18-199	169	23,000	49,144
Project 3: SC 165				
SC 165	SC 61 to SC 642	159	13,400	39,220
SC 165	SC 642 to S-18-199	161	17,000	29,466
SC 165	Rantowels Cr. to SC 61	155	4,800	12,100
Project 4: US 78				
US 78	S-18-58 to Summerville	137	14,800	22,852
US 78	S-18-58 to SC 27	135	6,800	14,144
US 78	SC 27 to US 178	134	7,500	15,837
US 78	US 178 to St. George	133	5,300	10,536
Project 5:				
Orangeburg Loop				
S-18-22	SC 642 to US 17A	209	9,800	23,139
S-18-22	US 17A to S-18-58	211	10,100	22,796
S-18-58	S-18-22 to US 78	241	5,600	13,933
S-18-58	US 78 to I-26	240	7,700	23,559



### **Urgency of Projects/Projected Population Growth**

Dorchester County is the fastest growing county in South Carolina. Between 2000 and 2010, the population increased from 96,413 to 136,555, an increase of 41.6%. **Table 2** shows the Dorchester County population projections calculated by South Carolina Budget and Control Board, Office of Research and Statistics, for 2015 and 2120. (The projections were based on the 2000 census and the 2007 population estimates.)

Table 2
Dorchester County Population Projections

Year	Population	% Increase from 2000 Census
2010	136,555 (census #)	41.6%
2015	139,370 (projection #)	44.6%
2020	149,300 (projection #)	54.8%

In view of the rapid growth of Dorchester County, conventional funding sources are not adequate to fund the transportation infrastructure necessary to support this growth.



### **Resolutions of Support**

The Dorchester County Citizens Committee on June 27, 2004, unanimously agreed that these projects should be undertaken. On November 2, 2004, Dorchester County voters agreed to a  $1\phi$  sales tax to fund these projects. This demonstrates the local commitment/support for these projects.

Letters, resolutions of support, and a copy of Local Question Number 1 in support for these projects from the following entities are provided in **Appendix A:** 

- 1. South Carolina Transportation Infrastructure Bank Board Meeting November 27, 2007 Meeting Minutes
- 2. Dorchester County Citizens Committee Letter/Bylaws
- 3. Dorchester County Voters Referendum
- 4. Cooperative Intergovernmental Agreement between the Dorchester County Sales Tax Authority and the South Carolina Department of Transportation
- 5. Town of Summerville Letter
- 6. City of North Charleston Letter
- 7. Town of Ridgeville Letter
- 8. Town of Harleyville Letter
- 9. Town of St. George Letter
- 10. Town of Reevesville Letter
- 11. Greater Summerville Dorchester County Chamber of Commerce Letter
- 12. Dorchester County Economic Development Letter
- 13. CHATS Financial Statement



23

### FINANCIAL PLAN

### **Cost of Projects**

Based on preliminary estimates, the total cost of the 22 projects in the Dorchester County program, plus the Orangeburg Loop, is \$384.24 million. The 1¢ Sales Tax Referendum allows the sale of bonds to generate a maximum of \$125 million. These bond funds, combined with the previously described additional funding, yield an updated funded program amounting to \$269.40 million. Therefore, Dorchester County now has a \$114.84 million shortfall in the program, which is the basis for this updated application. Dorchester County is requesting \$114.84 million in assistance from the STIB to complete their program. This shortfall, along with the \$19 million allocated by the STIB on February 9, 2012, is 34.8% of the entire program (65.2% match).

Dorchester County is requesting the financial assistance to apply to the five major projects previously described.

Table 3
Estimates for the Five (5) Major Projects

Project	Termini	Length	Cost
		(miles)	(\$millions)
1. Berlin G. Myers Parkway	SC 165 to US 17A	3.3	79.48
2. SC 642 (Dorchester Road)	S-18-199 to US 17A	5.3	39.83
3. SC 165 (Bacons Bridge Road)	Existing 4 lanes to New High School	6.5	49.99
4. US 78	S-18-65 to St. George	24.5	70.90
5. Orangeburg Loop	SC 642 to I-26	9.3	65.0
		Total	305.2



### **Assistance Requested**

The amount of assistance requested from the SIB is \$114.84 million as shown in **Table 4.** The balance required for the projects will be provided from funding sources below.

Table 4
Funding Sources

Source	Amount (\$millions)	Percent
State Infrastructure Bank (Request)	\$114.84	29.9%
State Infrastructure Bank (2/2012 Allocation)	\$19.00	4.9%
Local Sales Tax Bonds	\$125.00	32.5 %
Excess Tax Revenue and Interest	\$24.00	6.3%
Miscellaneous Area Contributions	\$2.70	0.7%
Federal Guideshare	\$27.00	7.0%
Earmarks	\$8.20	2.1%
ARRA Funds	\$1.00	0.3%
ARRA Replacement Funds	\$14.66	3.8%
Safety Funds	\$3.25	0.9%
2011 Fed. Match Program	\$8.08	2.1%
2012 Fed. Match Program	\$9.61	2.5%
2013 Federal Match Program	\$1.30	.3%
Rural Guideshare	\$25.60	6.7%
Total	\$384.24	100%

### **Local Funding Sources**

Dorchester County voters have already passed a 1¢ sales tax that will generate \$125 million for these projects. The interest and excess tax collections will generate \$24 million. Miscellaneous contributions from the local area total \$2.70 million.

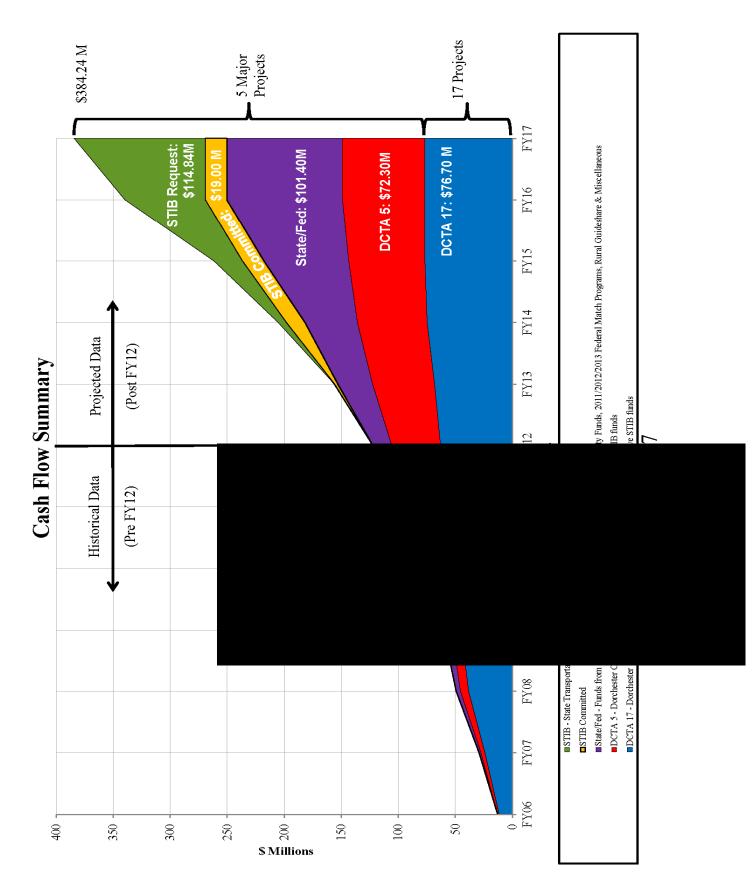
### **Type of Assistance Requested**

Dorchester County requests that the funding from the STIB be in the form of a \$114.84 million grant. The money generated from the  $1\phi$  sales tax and the other sources of funding previously described will provide the remaining 65.2% of the programs costs.

### **Schedule of Revenues and Expenditures**

Dorchester County has been collecting the sales tax and the majority of the projects are underway. Figures 7 and 8 show funding that has already been spent, the projected expenditures, and when the funding assistance will be needed from the STIB. Additionally, Figures 7 and 8 illustrate that the current Program will exhaust all of the \$125 million sales tax revenue and the other sources of funding without the program being completed. Some funding is needed now, or in the coming months, to either begin development of certain projects or continue the development of others. The funding for construction could come in subsequent years.







## Funding Source

	${ m EA}~06$	FY07	FY 08	FY 09	FY 10	FY 11	FY 12	FY 13	FY 14	FY 15		H	Total
STIB	\$0.00	\$0.00	\$0.00	\$0.00	\$0.00	\$0.00	\$0.00	\$0.00	\$7.00	\$17.84	\$45.50	\$44.50	\$114.84
STIB 2/2012	\$0.00	\$0.00	\$0.00	\$0.00	\$0.00	\$0.00	\$0.00	\$3.00		\$2.50			\$19.00
State/Fed	\$0.00	\$1.64	\$2.09	\$3.42	\$1.60	\$3.65	\$4.10	\$13.99		\$28.48			\$101.40
DCTA (5)	\$1.34	\$2.13	\$3.68	\$1.25	\$12.59	\$1.18	\$20.55	\$11.59		\$5.60			\$72.30
DCTA (17)	\$11.57	\$12.52	\$14.33	\$6.54	\$5.64	\$7.58	\$4.80	\$5.25		\$1.96			\$76.70
Total	\$12.91	\$16.29	\$20.10	\$11.21	\$19.83	\$12.41	\$29.45	\$33.83		\$56.38			\$384.24

# Project Requirements

FM jor         FY 06         FY 07         FY 08         FY 10         FY 11         FY 12         FY 13         FY 14         FY 15         FY 16         FY 17         FY 17         FY 17         FY 16         FY 17         FY 17 <t< th=""><th></th><th></th><th></th><th></th><th></th><th></th><th></th><th></th><th></th><th></th><th></th><th></th><th></th><th>Ī</th></t<>														Ī
\$4.83       \$24.41       \$28.54       \$42.79       \$54.42       \$78.03       \$44.50         \$15.27       \$7.00       \$5.79       \$7.58       \$5.04       \$5.29       \$6.51       \$1.96       \$0.00       \$0.00         \$20.10       \$11.21       \$19.83       \$12.41       \$29.45       \$33.83       \$49.30       \$56.38       \$78.03       \$44.50		FY 06	FY07	FY 08	FY 09	FY 10	FY 11	FY 12	FY 13	FY 14	FY 15	FY 16	FY 17	Total
\$15.27 \$7.00 \$5.79 \$7.58 \$5.04 \$5.29 \$6.51 \$1.96 \$0.00 \$0.00 \$0.00 \$20.10 \$11.21 \$19.83 \$12.41 \$29.45 \$33.83 \$49.30 \$56.38 \$78.03 \$44.50	5 Major	\$1.34	\$3.26	\$4.83	\$4.21	\$14.04	\$4.83	\$24.41	\$28.54	\$42.79	\$54.42	\$78.03	\$44.50	\$305.20
\$11.21 \$19.83 \$12.41 \$29.45 \$33.83 \$49.30 \$56.38 \$78.03 \$44.50	17 Minor	\$11.57	\$13.03	\$15.27	\$7.00	\$5.79	\$7.58	\$5.04	\$5.29	\$6.51	\$1.96	\$0.00	\$0.00	\$79.04
	Total	\$12.91	\$16.29	\$20.10	\$11.21	\$19.83	\$12.41	\$29.45	\$33.83	\$49.30	\$56.38	\$78.03	\$44.50	\$384.24

### **DCTA Funds**

	FY 06	FY07	FY 08	FY 09	FY 10	FY 11	FY 12	FY 13	FY 14	FY 15	FY 16	FY 17
DCTA funds	\$12.91	\$14.65	\$18.01	87.79	\$18.23	\$8.76	\$25.35	\$16.84	\$13.37	\$7.56	\$5.53	\$0.00
Cumulative	\$12.91	\$27.56	\$45.57	\$53.36	\$71.59	\$80.35	\$105.70	\$122.54	\$135.91	\$143.47	\$149.00	\$149.00

### Figure 8



### **Project Useful Life**

See Cooperative Intergovernmental Agreement in Appendix A.

### **Project Maintenance**

See Cooperative Intergovernmental Agreement in Appendix A.

### **Project Priorities**

Priorities for receiving STIB funding for the five major projects are established based on "keeping the pump primed" so that a funding shortfall would not occur and result in a project being inactivated. So far DCTA has been able to keep all of their projects moving forward simultaneously, thanks primarily to the assistance of the SCDOT in securing additional funding.

On February 9, 2012, the STIB approved financial assistance of \$19 million for Dorchester County. The financial assistance was allocated to the projects as follows:

- \$13 Million Widening of SC 165 from two lanes to five lanes from Carolinian to Ashley Ridge High School (SC 165 Delemar Highway Phase)
- \$4 Million U.S. Highway 78 Phase 3 Right-of-Way
- \$750,000 U.S. Highway 78 and Deming Way Intersection Improvement
- \$1.25 Million Orangeburg Road and Butternut Intersection Improvement (near Pinewood Prep.)

This financial assistance from the STIB allowed three of the four Dorchester County Projects described in Table 5: Funding Priorities to continue moving forward and a reprioritization of the remaining funding requirements. The Berlin Myers Parkway Phase 3 construction funding did not receive any allocation and is now the number 1 funding priority. **Table 5** depicts these revised funding priorities that would keep all of the five major projects moving forward to their completion:

Table 5 Funding Priorities

	Funding	
Project	Amount	When Needed
Project 1: Berlin Myers Parkway Phase 3	\$30 Million	1 <sup>st</sup> Quarter 2014
Project 4: US 78 Improvements Phase 3	\$21.09 Million	3 <sup>rd</sup> Quarter 2013
Right-of-Way Acquisition	Funded	2 <sup>nd</sup> Quarter 2013
US 78/Deming Way Inter. Improvement	Funded	1 <sup>st</sup> Quarter 2013
Project 5: Orangeburg Loop Improvements	\$63.75 Million	1 <sup>st</sup> Quarter 2013
Orangeburg Rd./Butternut Rd. Inter. Imp.	Funded	1 <sup>st</sup> Quarter 2013
Project 3: SC 165 (Bacons Bridge Road Phase)	Funded	
SC 165 ( Delemar Highway Phase)*	Funded	4 <sup>th</sup> Quarter 2012
Project 2: SC 642 Improvements	Funded	
Total	\$114.84 Million	
*Segment to new Ashley Ridge High School		



### PROJECT APPROACH

Since Dorchester County passed the 1¢ sales tax on November 2, 2004 and begun collecting revenues, preliminary engineering has begun on all the 22 projects listed in the bond referendum. Most of the smaller projects have already been completed. No preliminary engineering has begun on the Orangeburg Loop project as described in this application. Each project will include preliminary engineering/environmental, right-of-way acquisition, and construction.

### **Project Schedule**

The estimated time frame for completion of each major activity for the 5 major projects is shown in **Table 6.** 

The implementation schedule is illustrated in Figure 9



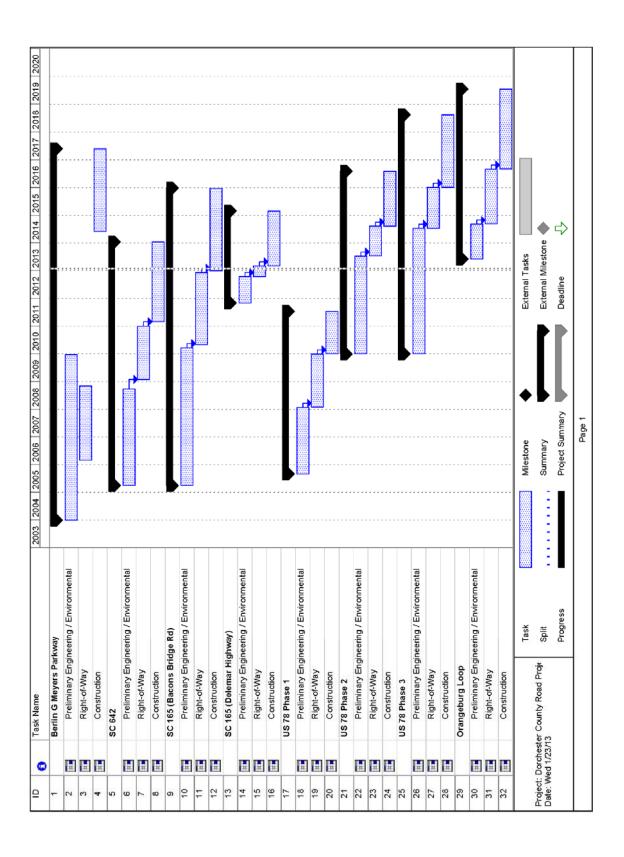
Table 6
Project Completion Schedule

	mpletion Schedule	
Project/Activity	Start	End
Project 1: Berlin G. Myers Parkway		
Preliminary Engineering/Environmental		Complete
Right-of-Way		Complete
Construction	Waiting on Permits (Add. Funding Needed)	
Project 2: SC 642		
Preliminary Engineering/Environmental		Complete
Right-of-Way		Complete
Construction	Underway	November 2013
Project 3: SC 165 (Bacons Bridge Road)		
Preliminary Engineering/Environmental		Complete
Right-of-Way		Complete
Construction	Underway	2 <sup>nd</sup> Quarter 2015
Project 3: SC 165 (Delemar Highway)*		
Preliminary Engineering/Environmental	Underway	2 <sup>nd</sup> Quarter 2014
Right-of-Way	2 <sup>nd</sup> Quarter 2014	2 <sup>nd</sup> Quarter 2115
Construction	2 <sup>nd</sup> Quarter 2015	2 <sup>nd</sup> Quarter 2017
*Segment to new Ashley Ridge High School		
Project 4: US 78 Phase 1		
Preliminary Engineering/Environmental		Complete
Right-of-Way		Complete
Construction		Complete
Project 4: US 78 Phase 2		
Preliminary Engineering/Environmental	Underway	2 <sup>nd</sup> Quarter 2013
Right-of-Way	2 <sup>nd</sup> Quarter 2013	2 <sup>nd</sup> Quarter 2014
Construction	2 <sup>nd</sup> Quarter 2014	3 <sup>rd</sup> Quarter 2016
Project 4: US 78 Phase 3		
Preliminary Engineering/Environmental	Underway	1 <sup>st</sup> Quarter 2013
Right-of-Way	1 <sup>st</sup> Quarter 2014	1 <sup>st</sup> Quarter 2015
Construction	1 <sup>st</sup> Quarter 2015 (Unfunded)	3 <sup>rd</sup> Quarter 2017
Project 4A: US 78/Deming Way Int. Improvement		
Preliminary Engineering/Environmental		Complete
Right-of-Way		Complete
Construction	1 <sup>st</sup> Quarter 2013	3 <sup>rd</sup> Quarter 2013
Project 5: Orangeburg Loop		
Preliminary Engineering/Environmental	1 <sup>st</sup> Quarter 2013 (Unfunded)	1 <sup>st</sup> Quarter 2015
Right-of-Way	1 <sup>st</sup> Quarter 2015 (Unfunded)	4 <sup>th</sup> Quarter 2016
Construction	4 <sup>th</sup> Quarter 2016 (Unfunded)	4 <sup>th</sup> Quarter 2019
Project 5A: Orangeburg Rd./Butternut Rd. Int. Imp.		
Preliminary Engineering/Environmental	1 <sup>st</sup> Quarter 2013	1 <sup>st</sup> Quarter 2014
Right-of-Way	1 <sup>st</sup> Quarter 2014	3 <sup>rd</sup> Quarter 2014
Construction	3 <sup>rd</sup> Quarter 2014	2 <sup>nd</sup> Quarter 2015

Construction 3<sup>rd</sup> Quarter 2014 2<sup>nd</sup> Q

Note: "Unfunded" means STIB funds not yet allocated or other funds (yet to be identified) are needed to continue project.







### Current Project Status for the 5 major projects

All projects are being developed in compliance with the Federal National Environmental Policy Act of 1969 as amended, so they can remain eligible for Federal Funding.

### Project 1: Berlin G. Myers Parkway

- Right-of-Way Acquisition Complete
- Waiting on USACE permit and FEMA approval (Additional Funding Needed)

### Project 2: SC 642

Construction Underway

### **Project 3: SC 165 (Bacons Bridge Road Phase)**

• Construction Underway

### **Project 3: SC 165 (Delemar Road Phase)** (Segment to new Ashley Ridge High School)

- Preliminary Engineering Underway
- Right-of-Way Acquisition Begin 2<sup>nd</sup> Quarter 2014
- Construction Begin 2<sup>nd</sup> Quarter 2015

### Project 4: US 78 Phase 1

• Construction complete

### Project 4: US 78 Phase 2

- Preliminary Engineering Underway
- Right-of-Way Acquisition Begin 2<sup>nd</sup> Quarter 2013
- Construction Begin 2<sup>nd</sup> Quarter 2014

### Project 4: US 78 Phase 3

- Preliminary Engineering Underway
- Right-of-Way Acquisition Begin 1<sup>st</sup> Quarter 2014
- Construction Begin 1<sup>st</sup> Quarter 2015 (Unfunded)

### **Project 4A: US 78/Deming Way Intersection Improvement**

- Right-of-Way Acquisition Complete
- Construction Begin 1<sup>st</sup> Quarter 2013

### **Project 5: Orangeburg Loop**

• Preliminary Engineering (Unfunded)

### Project 5A: Orangeburg Road/Butternut Road Intersection Improvement

- Preliminary Engineering Begin 1<sup>st</sup> Quarter 2013
- Right-of-Way Acquisition Begin 1<sup>st</sup> Quarter 2014
- Construction Begin 3<sup>rd</sup> Quarter 2014



### **Potential Obstacles**

The projects have been selected, the Dorchester County voters have approved the  $1\phi$  sales tax, the DCTA has been formed, collection of taxes has begun, and an IGA with SCDOT has already been signed. Coordination with the environmental resource agencies has begun as well. The only major obstacle to completing Dorchester County's Program is securing the necessary funding.

### **Responsible Entity**

Dorchester County will be responsible for all aspects of the planning, design, right-of-way acquisition, and construction of the projects. SCDOT will assist Dorchester County in all aspects of the projects and will assume maintenance responsibility once the project has been constructed and accepted by SCDOT. Please refer to the IGA found in **Appendix A** if additional details are needed.



### **APPENDIX A**

- 1. South Carolina Transportation Infrastructure Bank Board Meeting February 15, 2012 Meeting Minutes
- 2. South Carolina Transportation Infrastructure Bank Board Meeting November 27, 2007 Meeting Minutes
- 3. Dorchester County Citizens Committee Letter/Bylaws
- 4. Dorchester County Voters Referendum
- 5. Cooperative Intergovernmental Agreement between the Dorchester County Sales Tax Authority and the South Carolina Department of Transportation
- 6. Town of Summerville Letter
- 7. City of North Charleston Letter
- 8. Town of Ridgeville Letter
- 9. Town of Harleyville Letter
- 10. Town of St. George Letter
- 11. Town of Reevesville Letter
- 12. Greater Summerville Dorchester County Chamber of Commerce Letter
- 13. Dorchester County Economic Development Letter
- 14. CHATS Financial Statement



### APPENDIX A

### South Carolina Transportation Infrastructure Bank

**BOARD OF DIRECTORS** 

Donald D. Leonard Chairman

Max Metcalf Vice-Chairman

Richard L. Tapp, Jr. Secretary

R. Eddie Adams

**Emest Duncan** 

Senator Hugh K. Leatherman, Sr.

Representative Chip Limehouse



Debra R. Rountree Director, Infrastructure Bank Operations

955 Park Street Columbia, SC 29201 P: (803) 312-5674 rountreedr@scdot.org

February 15, 2012

The Honorable Hugh K. Leatherman, Sr., Chairman Joint Bond Review Committee 109 Gressette Building Columbia, South Carolina 29201

RE: SCTIB Bond Refunding and Project Approval Requests

### Dear Chairman Leatherman:

The South Carolina Transportation Infrastructure Bank (SCTIB) or Bank Act (South Carolina Code Sections 11-43-110 to 11-43-630) requires Joint Bond Review Committee (JBRC) approval of financial assistance provided by the Bank for a qualified project, the issuance of bonds by the Bank in providing the financial assistance to qualified projects, and the issuance by the Bank of revenue refunding bonds.

At its meeting of January 25, 2012, JBRC approved the SCTIB's request to issue refunding bonds in the amount of up to \$205.3 million. Since that approval, markets have improved and the SCTIB is hereby requesting approval of an increase in the amount of revenue refunding bonds. Based on current analysis of its financial advisor, the Bank is requesting the approval to refund up to \$354.4 million principal value of existing bonds resulting in a current projected net present value savings of \$24.6 million. Prior to the issuance of any series of refunding bonds, the SCTIB Board will approve the final details of the competitive sale of the refunding bonds, including interest rates, maturity dates and redemption provisions.

In addition, the SCTIB issued \$60 million of General Obligation bonds in 2004. The Office of State Treasurer has been reviewing the State's GO debt portfolio and has identified a potential savings of \$3.7 million by refinancing a portion of the outstanding GO bonds, in an approximate amount of \$35 million, issued on behalf of the SCTIB. The SCTIB Board will take action to approve this refinancing prior to the date of the JBRC meeting and is requesting JBRC approval of this refunding. Payments from Charleston County and State Ports Authority related to the Ravenel Bridge are pledged by the SCTIB to debt service on these GO Bonds of the SCTIB.

On February 9, 2012, the SCTIB Board approved financial assistance for several projects. Most of these applications had been pending for several years. After thorough analysis of the project funding requests by the Evaluation Committee of the SCTIB, the Committee ranked the project requests per the

established criteria and recommended funding certain amounts. Each applicant is providing a local match. The following applications were approved by the SCTIB Board for an initial amount of funding to move forward with priority projects included in their applications:

City of Aiken – Up to \$13.5 million Beaufort County – Up to \$24.9 million Dorchester County – Up to \$19 million Jasper County – Up to \$3.9 million

Also, the SCTIB Board approved a request by the City of Charleston in the amount of \$88 million to be funded from non-committed revenues beginning in FY2017. The City and Federal Highway Administration are providing funding for the project.

All of the funding approvals were made subject to the following conditions:

- (1) the Bank, applicant and SCDOT (if participating in the Project) enter into an Intergovernmental Agreement and any other instruments or agreements required by the Bank, all in a form and with contents and terms acceptable to the Bank, to implement the foregoing action by the Bank and these conditions;
- (2) the receipt of any approvals from the Joint Bond Review Committee of the General Assembly and any other governmental authorities required by the South Carolina Transportation Infrastructure Bank Act or any other applicable law or regulation to implement this action by the Bank;
- (3) the Bank shall determine in its discretion that the foregoing action by the Bank will not have any adverse impact on the Bank or its financial assistance obligations to projects previously approved for such assistance by the Bank; and
- (4) the receipt of all other financial contributions or in kind contributions to or matches for the Project from all sources and participants other than the Bank on such schedule as the Bank shall set after consultation with the participants in the Project;
- (5) the Bank may require the applicant to pledge some or all of its financial contributions to the Project to the payment of debt issued by the Bank, and the applicant shall enter into and execute all agreements, instruments, documents, provisions and terms deemed necessary by the Bank to accomplish this obligation;
- (6) any funds committed to the Project remaining after completion of the Project must be transferred to the Bank unless this condition is waived or modified by the Bank.

The Financial Advisor for the SCTIB advised that the SCTIB currently has capacity to provide the financial approvals shown above.

Therefore, the Bank is requesting the JBRC take the following action:

Approve the issuance of revenue refunding bonds in an amount sufficient to refund up to \$354.4 million principal value of existing revenue bonds subject to final approval by the Bank Board.

Approve the issuance of refunding general obligation bonds in an amount sufficient to refund up to \$35 million principal value of existing general obligation bonds subject to final approval by the Bank Board.

Approve the Bank providing grants to applicants as follows:

City of Aiken - Up to \$13.5 million

Beaufort County - Up to \$24.9 million

**Dorchester County - Up to \$19 million** 

Jasper County - Up to \$3.9 million

and issuance of up to \$61,300,000 in revenue bonds for these projects.

Approve the Bank providing a grant to the City of Charleston in the amount of \$88 million from uncommitted revenues beginning in FY2017.

Thank you for your consideration of this request. Should you have any questions, please contact Debra Rountree at (803) 312-5674.

Buncerely,

Donald D. Leonard Chairman

cc: B

Bank Board

Hon. Curtis Loftis, State Treasurer

Rick Harmon

Debra Rountree

Angela Feaster

Wayne Corley

Bill Youngblood

Jim Holly

SCTIB Board Approvals – Feb. 9, 2012

### Dorchester County - Total \$19 million

\$13 Million - Widen SC Highway 165 from two lanes to five lanes from Carolinian to Ashley Ridge High School

\$4 Million - U.S. Highway 78 Phase 3 Right-of-Way

\$750,000 - U.S. Highway 78 and Deming Way Intersection Improvement

\$1.25 Million - Orangeburg Road and Butternut Road Intersection Improvement (near Pinewood Prep)

The local match for these projects is from Dorchester County's capital projects sales tax.

### Beaufort County -- Total \$24.9 million

Widening SC170

The local match for these projects is from Beaufort County's capital projects sales tax.

### City of Alken - Total \$13.5 million

Widening of SC Highway 118 - Hitchcock Parkway and Northwest By-Pass - \$9.5 million

University Parkway widening - \$3.1 million

Turn Lanes for Dougherty Road [SC 419] at Whiskey Road [SC Hwy. 19] - \$.9 million

The local match for the project is from Aiken County's capital projects sales tax.

### Jasper County - Total \$3.9 million

New Exit 3 interchange on I-95 – Interchange Justification Reports and NEPA processes

The local match for the project is a federal grant and in kind contributions of RW and construction

### City of Charleston - Total \$88 million from excess revenues beginning in FY2017

US17/Septima Clark Transportation and Drainage Improvement Project

The local match for the project is from federal grants and City of Charleston revenues

					Œ	Funding Source		
Project	SIB Approval / Date	JBRC Approval Date	Approved Amount	Revenue Bonds	Rev/GO Bonds	TIFIA Loan	Other	Total
Aiken County Additional Aiken County Additional Aiken County City of Aiken	12/12/01 2 6/30/06 8 11/27/07 3 2/9/2012	212/02 81/06 3/5/08	165,000,000 30,000,000 18,062,923 13,500,000 226,562,923	165,000,000 30,000,000 18,062,923 13,500,000 226,562,923				165,000,000 30,000,000 18,062,923 13,500,000 226,562,923
Beaufort County Additional Beaufort County	7/1/98	7/28/98 8/2/05	140,000,000	ŧ	86,000,000		54,000,000	140,000,000
Additional Beaufort County Transferred to US 17 ACE Basin Beaufort County SC 170	8/20/09 2/9/12	12/2/2009	(10,000,000) 24,900,000 164,900,000	24,900,000 24,900,000	86,000,000	ŧ	54,000,000	24,900,000 164,900,000
Berkeley County Jedburg Road Improvements - Phase I Jedburg Road Improvements - Phase II Frontage Road Component of Sheep Island Interchange Sheep Island Interchange Project I-26 Widending MM 199 to ~ MM 197	2/6/09 2 2/6/09 2 5/18/09 6 2/17/2011 1/17/2012 1	218/09 218/09 6/3/09 4/6/2011 1/25/2012	6,401,000 22,563,000 2,100,000 6,500,000 15,000,000 52,564,000	6,401,000 22,563,000 2,100,000 6,500,000 15,000,000 52,564,000				6,401,000 22,563,000 2,100,000 6,500,000 15,000,000 52,564,000
Cooper River Bridge Cooper River Bridge Cooper River Bridge CRB Demolition	7/1/98 7. 2/3/01 2. 5/4/01 5. 7/15/05 88	7/28/98 2/6/01 5/29/01 8/2/05	420,000,000 13,000,000 217,000,000 62,100,000 712,100,000	13,000,000 62,100,000 75,100,000	380,000,000	215,000,000	40,000,000 2,000,000 42,000,000	420,000,000 13,000,000 217,000,000 62,100,000 712,100,000
Charleston County (Mark Clark & Mt. Pleasant) Additional Charleston County Additional Charleston County-Town of Mt. Pleasant	6/30/06 8/ 11/27/07 3/ 11/27/07 3/ 2/17/2011	8/1/06 3/5/08 3/5/08 4/6/2011	106,000,000 354,000,000 11,400,000 6,010,000 477,410,000	106,000,000 354,000,000 11,400,000 6,010,000 477,410,000				106,000,000 354,000,000 11,400,000 6,010,000 477,410,000
Dorchester County	2/9/2012		19,000,000	19,000,000				19,000,000
Florence County	7/15/05 8/	8/2/05	375,000,000	250,000,000			125,000,000	375,000,000
GRID GRID	7/1/98 7/1/00 2/2/15/02 9/2/15/02	7/28/98 2/6/01 9/12/02	561,000,000 19,000,000 12,000,000	19,000,000	350,000,000		211,000,000	561,000,000 19,000,000 12,000,000
פאום		S0/17	617,000,000	19,000,000	387,000,000	•	211,000,000	617,000,000
Horry County - Table I (Phase I) Horry County - Table I (Phase II) Horry County - Table III	12/8/97 1/ 12/8/97 7/ 17 2/9/98	1/6/98 7/28/98 7/28/98	337,346,342 208,000,000 200,000,000	337,346,342 200,000,000	208,000,000			337,346,342 208,000,000 200,000,000

. For abaselianian ( )

					F	Funding Source		
Project	SIB Approval Date	JBRC Approval Date	Approved Amount	Revenue Bonds	Rev/GO Bonds	TIFIA Loan	Other	Total
Conway Bypass - Phase II Additional Table I Horry County - RIDE II Additional RIDE II Multi-Project Loan Additional RIDE II	3/3/99 3/17/99 12/12/01 7/15/05 8/10/2011	3/4/99 4/27/99 2/12/02 8/2/05 1 9/14/2011 11/1/06	95,000,000 48,000,000 198,000,000 37,000,000 (12,000,000) 31,256,000	95,000,000 48,000,000 198,000,000 37,000,000 (12,000,000) 31,256,000 934,602,342	208,000,000	•	,	95,000,000 48,000,000 198,000,000 37,000,000 (12,000,000) 31,256,000 1,142,602,342
Horry County - 2007 (Car. Bays (SC31) & SC707) Additional Horry County Additional Horry County Reduce funding and move to I-73	6/30/06 11/27/07 11/27/07 5/28/09	8/1/06 3/5/08 3/5/08 6/3/09	40,000,000 110,000,000 85,000,000 (10,000,000) 225,000,000	40,000,000 110,000,000 85,000,000 (10,000,000) 225,000,000				40,000,000 110,000,000 85,000,000 (10,000,000) 225,000,000
I-73 (multiple counties)	5/28/09	6/3/09	10,000,000	10,000,000				10,000,000
Jasper County	2/9/2012	Α.	3,900,000	3,900,000				3,900,000
Lexington Additional Lexington Additional Lexington transferred to US17 ACE Basin	7/1/98 7/15/05 8/20/09	7/28/98 8/2/05 12/2/2009	115,000,000 10,000,000 (10,000,000) 115,000,000		109,000,000	•	6,000,000	115,000,000
York York Additional York	7/1/98 10/17/00 7/15/05	7/28/98 2/6/01 8/2/05	229,000,000 28,000,000 18,800,000 275,800,000	28,000,000 18,800,000 46,800,000	130,000,000	1	000'000'66	229,000,000 28,000,000 18,800,000 275,800,000
Guardraits	2/3/01	2/6/01	30,000,000				30,000,000	30,000,000
SCDOT - US17 SCDOT - US17 ACE Basin	6/30/06 8/20/09	8/1/06 12/2/09	93,000,000 20,000,000 113,000,000	93,000,000 20,000,000 113,000,000				113,000,000
SCDOT Bridge Replacements	8/10/2011	1 9/14/2011	12,000,000				12,000,000	12,000,000
Additional Bonding Capacity Additional Revenue Bond approval	4/1/04	7/28/98 4/20/04	20,000,000	215,000,000	20,000,000	(215,000,000)		20,000,000
Totals			4,591,839,265	2,692,839,265	1,320,000,000	•	579,000,000	4,591,839,265

SIB Projects JBRC Approval - Summary by Project

JBKC Approval - Summary by Project				Funding Source			
Project	Approved Amount	Revenue Bonds	Rev/GO Bonds	TIFIA Loan	Other	Total	
Aiken	226,562,923	226,562,923		ı	1	226,562,923	
Beaufort	164,900,000	24,900,000	86,000,000	1	54,000,000	164,900,000	
Berkeley County	52,564,000	52,564,000	•	ı	1	52,564,000	
Cooper River Bridge	712,100,000	75,100,000	380,000,000	215,000,000	42,000,000	712,100,000	
Charleston County (Mark Clark & Mt. Pleasant)	477,410,000	477,410,000	1	t	ŧ	477,410,000	•
Dorchester County	19,000,000	19,000,000	•	•	1	19,000,000	
Florence County	375,000,000	250,000,000	·	ı	125,000,000	375,000,000	
GRID	617,000,000	19,000,000	387,000,000	•	211,000,000	617,000,000	
Horry County - RIDE	1,142,602,342	934,602,342	208,000,000	ř.	•	1,142,602,342	
Horry County - 2007 (Car. Bays & SC707)	225,000,000	225,000,000	ŀ	1	f	225,000,000	
L-73	10,000,000	10,000,000	•	•	ı	10,000,000	
Jasper County	3,900,000	3,900,000	ı	,		3,900,000	
Lexington	115,000,000	r	109,000,000	•	6,000,000	115,000,000	
York	275,800,000	46,800,000	130,000,000	•	000'000'66	275,800,000	
Guardrails	30,000,000				30,000,000	30,000,000	
US17 Loan to SCDOT	113,000,000	113,000,000	ı	1	ì	113,000,000	
SCDOT Bridge Replacementq	12,000,000	12,000,000				12,000,000	
Additional Bonding Capacity	20,000,000		20,000,000		3	20,000,000	
Additional Revenue Bond approval		215,000,000		(215,000,000)			
Totals	4,591,839,265	2,704,839,265	1,320,000,000	ı	567,000,000	4,591,839,265	

### **MINUTES**

South Carolina Transportation Infrastructure Bank Board Meeting

> 955 Park Street Room 306 Columbia, SC

November 27, 2007 1:30 p.m.

NOTE: Notification of the time, date, place and agenda of this meeting has been posted and sent, in accordance with the provisions of the South Carolina Freedom of Information Act, to all persons or organizations, local news media, and other news media what requested notification of the time, date, place and agenda of this meeting. Efforts to notify the requesting person or entity include, but are not limited to, the transmissions of notice by U. S. Mail or facsimile.

Present:

Donald D. Leonard, Chairman, Presiding

Richard L. Tapp, Jr., Secretary Senator Hugh K. Leatherman, Sr.

Max Metcalf Ernest Duncan

Representative Chip Limehouse

**Bobby Jones** 

Others present: Debra Rountree, Director of Bank Operations; Jim Holly, Bank Counsel; Wayne Corley of the McNair Firm, the Bank's Bond Counsel; David Miller, Public Financial Management; representatives of SCDOT; representatives of the applicants; and members of the media and public.

The meeting was called to order by Chairman Leonard.

**Approve September 28, 2007 Minutes:** A motion was made by Senator Leatherman and seconded by Representative Limehouse to approve the Board Minutes of the meeting held September 28, 2007. The motion passed unanimously.

**Financial Plan Update:** After updating the project payout schedules, the Bank's financial advisor updated the current funding capacity of the Bank. Based on conservative assumptions, the Bank has approximately \$122 million in financial assistance capacity after fully funding all previously approved projects.

### **Consideration of Funding Request for Approved Projects:**

### **Horry County**

John Weaver, Horry County Attorney, and Steve Gosnell, Horry County Engineer, made a presentation the Bank commending the ongoing partnership between the Bank, the County, and SCDOT which has contributed to over \$1.1 billion in road improvements in the County. Mr. Gosnell advised that the most recent project approved by the Bank consists of the final leg of the Carolina Bays Parkway and widening of SC707. The Bank previously approved \$150 million in the form of a grant to this project. The County's contribution to the project from its capital projects sales tax is \$94 million. Mr. Gosnell reported that since the Bank's approval of the project in June 2006, the cost of the project has been re-evaluated. Based on increased right of way costs and increased construction costs, the revised cost estimate for the project is \$329 million, an increase of \$85 million. The County requested an increase in the grant from the Bank in the amount of \$85 million. Senator Leatherman made a motion to increase the funding from the Bank in the amount of \$85 million with any amounts received from sale of surplus right of way to be paid to the Bank or credited against the Bank's grant. The motion was seconded by Representative Limehouse and passed unanimously.

### **Aiken County**

Senator Ryberg presented Aiken County's request for additional funds for the Palmetto Parkway project. Funds requested include the following elements which were included in the original scope of the project:

I-20/US 25 Interchange bridge and US 25 widening	\$ 8,712,434
Completion of Clearwater Road to 5 lanes	\$ 5,889,000
Completion of the Multi-use Trail	<u>\$ 3,461,489</u>
Total	\$18,062,923

Mr. Jones made a motion to increase the Bank's funding for the Palmetto Parkway project by \$18,062,923. Mr. Duncan seconded the motion and it passed unanimously.

### **Town of Mount Pleasant**

Bobby Clair, consultant for the Town of Mount Pleasant, presented the Town's request for additional funds for the US17/I-526 Interchange Improvement project. The town requested an additional \$11.4 million to cover increased right of way costs. Representative Limehouse made a motion to increase the Bank's funding of the Mount Pleasant interchange project by \$11.4 million. The motion was seconded by Mr. Metcalf and passed unanimously.

### **Consideration of Evaluation Committee Recommendations:**

Mr. Metcalf advised the Board that the Evaluation Committee had met that morning and heard presentations from Berkeley County and Dorchester County on their project applications. Berkeley County's request includes a new interchange on I-26, improvements to the existing Jedburg Road interchange, improvements to frontage roads, widening 4.6 miles on I-26, and construction of a new road – Sheep Island Parkway. The project is related to economic investment in the form of manufacturing, distribution centers, and commercial development. The total project cost is \$178.3

million. The County requested financial assistance from the Bank in the form of a grant in the amount of \$115.8 million. The County's contribution in the amount of \$62.5 million, which includes \$33.8 million in impact fees and \$28.64 million in right of way donations. The Evaluation Committee recommended that the Board find this project an eligible project and qualified for financial assistance by the Bank.

Representative Limehouse made a motion that the Board finds this project eligible and qualified to receive financial assistance and approves the project for funding from the next available funds of the Bank, as determined by the Board, with certain conditions, as follows:

- The Bank determines in its discretion that all existing obligations on previously approved projects are fully funded;
- The County, SCDOT (if a party), and the Bank enter into an Intergovernmental Agreement satisfactory to the Bank at the time deemed appropriate by the Bank; and
- The Bank reserves the right to re-evaluate the project and funding when funds for the project become available.

Dorchester County's request includes five projects for widening or new construction to alleviate congestion and improve safety. The total cost of the five improvement projects is \$284.8 million. The County requested financial assistance from the Bank in the form of a grant in the amount of \$213.2 million. The County's contribution in the amount of \$46.4 million is from the County transportation sales tax. In addition, CHATS has included \$25.2 million for these projects in its transportation plan. The County advised no funding is needed from the Bank until July 2009. The Evaluation Committee recommended that the Board find this project an eligible project and qualified for financial assistance by the Bank.

Representative Limehouse made a motion that the Board finds this project eligible and qualified to receive financial assistance and approves the project for funding from the next available funds of the Bank, as determined by the Board, with certain conditions, as follows:

- The Bank determines in its discretion that all existing obligations on previously approved projects are fully funded;
- The County, SCDOT (if a party), and the Bank enter into an Intergovernmental Agreement satisfactory to the Bank at the time deemed appropriate by the Bank; and
- The Bank reserves the right to re-evaluate the project and funding when funds for the project become available.

The Board requested the Evaluation Committee rank the Berkeley and Dorchester County applications based on criteria set forth in the application evaluation process.

**Election of Vice-Chairman:** Mr. Tapp nominated Max Metcalf as Vice-Chairman of the Board of the Bank. Nominations were closed and Mr. Metcalf was elected by acclamation.

**Adjournment:** There being no other business, the meeting was adjourned by unanimous consent at 4:15 p.m.

Richard L. Tapp/Jr.

Secretary

# DORCHESTER COUNTY CITIZENS COMMITTEE

June 28, 2004

PO Box 96 St. George, SC 29477

Mr. Randy Scott Chairman Dorchester County Council 201 Johnston Street St. George, SC 29477

Mr. Chairman and Council Members:

This letter is submitted as a summary report of the status of finds to date by the Dorchester County Citizens Committee. As a committee we have met three times. During our most recent meeting of June 27, 2004, the committee unanimously agreed upon a list of twenty-two (22) identified road projects to be undertaken at an estimated cost of \$ 163.1 million. The list of projects agreed upon is attached to this letter. These projects are listed in no particular order of priority.

The committee recognizes the shortfall between the 163.1 million is estimated road project costs and the last projected potential \$ 114.6 million that can be funded from the proposed 1% sales tax. Several of the committee believes that this shortfall can be bridged by the qualification of several projects for Federal funding plus some financial support from SCDOT. It is the committee's opinion that all of these projects are doable at this time from a funding standpoint. The larger projects will probably require more time for engineering studies, surveying, property acquisition, etc. The more lengthy timing of the larger projects could allow several of the smaller projects to be started more quickly if the 1% sales tax is approved.

Again, it is believed that all of these projects are doable. However, there was strong sentiment that the representatives from the various areas of Dorchester County not be bypassed in having input into the prioritization process. The committee addressed the prioritization issue at the meeting, held on June 27, 2004.

If Dorchester County Council should need assistance in identifying and allocating funds for the various road projects the committee is willing to accept this responsibility at your discretion and direction.

The committee also gives thanks to Davis & Floyd, Ralph Whitehead Associates and

the SCDOT for their donated time and cost estimates. Their services were most valuable.

Respectfully yours,

Marshall Murdaugh

Chairman -- Dorchester County Citizens Committee

CC: Willie Davis - - Vice Chairman
Skip Elliott - - Councilman
Chris Murphy - Councilman
Jason Ward - Interim Administrator

Kenneth Waggoner – Councilman Larry Hargett - - Councilman Richard Rosebrock – Councilman

Attachments

# BYLAWS OF THE DORCHESTER COUNTY CITIZENS COMMITTEE

#### **ARTICLE I**

The name of this committee shall be Dorchester County Citizens Committee.

#### <u>ARTICLE II</u>

The object and purpose of this committee shall be to perform duties as specified herein and establish highway construction and maintenance needs and requirements for all roads except, Interstate Routes in Dorchester County.

#### ARTICLE III

The membership of the committee shall be as established by the Dorchester County Council and Mayor's of towns and cities within the county, and shall be composed of one (1) member each district and one (1) member each town or city.

#### ARTICLE IV

Section 1. The officers of the committee shall be a Chairman, a Vice-Chairman and a Secretary. These officers shall perform the duties prescribed by these bylaws and such other duties applicable to the office as prescribed by the parliamentary authority adopted by this committee.

Section 2. The officers shall be nominated and elected at the first regular meeting in May, 2004, and shall serve for one (1) year or until their successors are elected or until the mission is accomplished. Their term will begin at the time they are elected.

Section 3. If a vacancy should occur in any office by resignation or other reason, the committee shall fill that vacancy by election at the next regular meeting. The Vice-Chairman will not automatically advance to the position of Chairman.

#### ARTICLE V

Section 1. The regular meeting shall be called by the Chairman unless other wise ordered by the committee.

Section 2. Special meetings may be called by the chairman with notice to members and consent of at least six (6) members. The purpose of the special meeting shall be stated. In case of emergency three (3) days notice shall be given.

Section 3. Six (6) members of the committee shall constitute a quorum.

Section 4. Pursuant to the South Carolina Freedom of Information Act, Section 30-4-80, the Secretary shall post all meeting notices as required

#### ARTICLE VI

#### Committees

Section 1. A committee of Finance and Resources composed of three (3) members shall be appointed. The purpose shall be to maintain a perpetual record of resources, appropriations, and reserves.

Section 2. A committee on Technical Concerns composed of three (3) members shall be appointed. The purpose shall be to provide technical information and advice needed in order to make informed and practical decisions in the performance of prescribes duties.

Section 3. A committee on Compliance and Public Relations composed of three (3) members shall be appointed. The purpose shall be to monitor compliance with state law in the development and administration of the County Plan, to submit authorized news releases to the news media, and to perform any other approved assignments within the area of public relations.

Section 4. All standing committees shall be appointed by the Chairman and ratified by the Committee.

Section 5. Such other committees, standing or special, shall be appointed and ratified as the Chairman or the Committee shall from time to time deem necessary to carry on the work of the Committee. The Chairman shall be exofficio a member of all committees except one that may be appointed for the purpose of nominations for Committee officers.

#### ARTICLE VII

#### Parliamentary Authority

The rules contained in the current edition of Roberts Rules of Order Newly Revised shall govern the Committee in all cases to which they are applicable and in which they are not in conflict with these bylaws, any state statue that may govern the operation of the Committee, and any special rules of order the Committee may adopt.

#### ARTICLE VIII

#### Amendment of Bylaws

These bylaws may be amended at any regular meeting of the Committee by a twothirds vote, provided that the proposed amendment has been submitted in writing during the regular meeting.

Adopted in the regular Meeting of May 2004.

# STANDING RULES DORCHESTER COUNTY CITIZENS COMMITTEE

Rule 1. The time for regular meetings shall be 7:00 PM. The time for special meetings shall be determined by the circumstances justifying the call.

Rule 2. Request by an person for permission to address the Committee at any regular meeting shall be in writing with the subject of the presentation clearly stated, and must be received by the Chairman no later than two (2) weeks prior to the meeting at which any audience is desired. All requests shall be acknowledged by the Chairman at the earliest convenience with clear advice as to whether the audience will be allowed or denied and why. Presentations will be limited to three (3) per meeting, and the time for each will be limited to ten minutes.

#### Committee appointments made:

Finance: Chairman Ms. Margaret Goodwine

Ms. Margaret Goodwine Mr. Ralph James Mr. Phil Griffin

Technical: Chairman Mr. Jim McGraw

Mr. Wallace Ackerman

Mr. Scott Garcia

Compliance: Chairman Mr. Arnold Goodstein

Mr. Charles Ackerman Mr. Reginald Cusack

## DORCHESTER COUNTY CITIZENS COMMITTEE SIGNATURES

energy 11/2 Marchell	G17-2004
Curtis Marshall Murdaugh, Chairman	Date
the production	627. 200y
Scott Garcia	Date
Self St.	6/27/04
Sammy Stephens, Sr.	Date
PATING.	6/27/04
Wallace Ackerman	Date /
Mallafth Alberry	6/23/04
Phil Griffin	Date
Will guit Doublins	6/27/04
Margaret Goodwine	Date
Sim Mil from	06/27/14
Jim McGraw	06/27/14 Date
Jim McGraw	6/27/04
Sim Mil from	Date (
Jim McGraw  Arnold Goodstein  Alaba amex	Date (6/27/04
Jim McGraw  Arnold Goodstein  Ralph James	Date (
Jim McGraw  Arnold Goodstein  Alphanes  (horls W. Achema	Date  (a/27/04  Date  (b/27/04
Jim McGraw  Arnold Goodstein  Ralph James	Date (6/27/04
Jim McGraw  Arnold Goodstein  Alph Ames  Ralph James  Charles Ackerman  Lim Tutto	Date  6/27/04  Date  6/27/04  Date  Date
Jim McGraw  Arnold Goodstein  Ralph James  Charles Ackerman  Jim Tuten	Date  (a) 7/0 4  Date  (b) 27/04  Date  (b) 27/04  Date  (c) 27/04  Date
Jim McGraw  Arnold Goodstein  Alph Ames  Ralph James  Charles Ackerman  Lim Tutto	Date  6/27/04  Date  6/27/04  Date  Date

# Dorchester County Board of Elections & Registration

20) Johnston Street, St. George, South Carolina 29477

Board Members
Bobby E FBI, Chrir
Cosco E Bownso
Reymond L Carvin
Philip T. Jones
Lee FL Moukire
Chaiter W. Paarson, II
Mentil "Jeny" Sauerbrei



Director of Elections
Kathy Worthington
343 563,0167 or 332-0167
worthingtonsecur.com
Director of Voter Registration
tarkha Young
843 567-0132 or 832-0132
tyoungatoricteratercounty met

November 12, 2004

Mr. Burnet R. Maybank, III Director S. C. Department of Revenue Post Office Box 125 Columbia, South Carolina 29214

Dear Mr. Maybank.

Pursuant to Section 4-37-30 (A)(4), this letter shall serve as certification by the Dorchester County Board of Electrons and Registration of the results of the One-Cent (1%) Special Transportation Sales Tax Referendum which was held on November 2, 2004. Total number of votes cast in favor of the imposition of the sales tax was 17,855 and those opposed was 15,759.

On the question concerning the issuance of not exceeding \$1.25 million dollars in general obligation bonds to mature over a pennic not to exceed twenty-five years, the results were 19,708 in favor and 15,078 apposed.

The maximum cost of the project or projects to be funded in whole or in part from the proceeds of the tax was \$163,113,630.00 and the maximum time specified for the imposition of the tax was twenty-five years. The principal amount of bonds to be supported by the tax receiving a tavorable vote was not to exceed \$125 million dollars.

Should you need any further information from the Dorchester County Board of Elections and Registration concerning the Sales Tax Referendum which was held on November 2, 2004, in order to timely comply with the requirements of Section 4-37-30 (A)(4) so that it may be imposed effective May 1, 2005, please let me know immediately.

With every good wish. I remain

Nathy Worthingto

Director of Elections

VIA HAND DELIVERY

Willie Davis, Vice-Chaliman Domhester County Council

Ms. Barbara Brown, Local Government Analyst S.C. Department of Revenue P. O. Box 124 Columbia, South Carolina 29214

# DORCHESTER COUNTY BOARD OF ELECTIONS & REGISTRATION Minutes for November 5, 2004 Certification of November 2, 2004 General Election

Those Present
Chairman Bobby Hill
Queen Bowman
Jerry Sauerbrei
Lee Moultrie

Phil Jones Chuck Pearson Kathy Worthington

Chairman Hill called the meeting to order at 10:0 a.m in the County Council hearing room. He introduced members of the Board to those in attendance and the Board and Director were swom in.

Chairman Hill explained we had a lot of paper ballots. More paper was voted in this election than in our history. Over 42,000 voters came to the polls or voted absentee this election.

A ballot box was opened and the contents included 65 uncounted absentee ballots, and 479 provisional ballots. Curbside and failsafe ballots had been sorted on November 4 and likewise placed in the ballot box. The 65 unsigned or unwitnessed absentee ballots were considered voids. Commissioners Hill, Pearson and Moultrie reviewed each provisional ballot envelope to determine its eligibility to be counted and Commissioners Sauerbrei, Bowman and Jones opened eligible envelopes and placed the ballots face down on the table. Mr. Sauerbrei proceeded to read the ballots and Commissioners Bowman and Hill fallied the votes. Of the provisional ballots, 277 were counted and 202 were not counted.

Attached is a copy of the final court. Regarding the local questions on the ballot, local question number one, the One-cent Special Transportation Sales Tax Referendum, the total number of votes cast in favor was 17,855 and those opposed was 15,753. On local question number two concerning the issuance of not exceeding \$125 million dollars in general obligation bonds to mature over a period not to exceed twenty-five years, the results were 19,708 in favor and 15,078 opposed. On local question number three, the effort to dissolve St. George Gum Branch Watershed District, the results were 765 in favor and 467 opposed. On local question number four, the effort to dissolve Little Walnut-Tom and Kate Watershed District, the results were 634 in favor and 521 opposed.

Chairman Hill declared the winners for the countywide and school board races and reminded those who won the local house and senate seats that their race would be certified on the state level.

There being no further business before the Board, the meeting was adjourned at 4:35 p.m.

Respectfully submitted.

Kathy Worthington Director of Elections

oc: County Administrator, Jason Ward County Afforney, John Frampton, Esq.

# DORCHESTER COUNTY ORDINANCE NO. 2004- 10

#### AN ORDINANCE

PURSUANT TO S.C. CODE §4-37-30(A) AND SUBJECT TO APPROVAL BY REFERENDUM, AN ORDINANCE TO IMPOSE A ONE-CENT (1%) SPECIAL TRANSPORTATION SALES AND USE TAX FOR NOT MORE THAN TWENTY-FIVE YEARS; TO DEFINE THE TRANSPORTATION PROJECTS FOR WHICH THE PROCEEDS OF THE SALES TAX WILL BE USED; TO PROVIDE THE ESTIMATED CAPITAL COSTS OF THE PROJECTS TO BE FUNDED IN WHOLE OR IN PART FROM THE PROCEEDS OF THE SALES TAX AND THE PRINCIPAL AMOUNT OF BONDS TO BE SUPPORTED BY THE TAX; TO ORDER A COUNTY-WIDE REFERENDUM AUTHORIZING THE IMPOSITION OF THE SALES TAX AND ALLOW THE ISSUE OF GENERAL OBLIGATION BONDS; TO PRESCRIBE THE CONTENTS OF THE BALLOT QUESTIONS IN THE REFERENDUM; TO PROVIDE FOR AN EFFECTIVE AND TERMINATION DATE FOR THE TAX; TO PROVIDE FOR SEVERABILITY AND OTHER MATTERS RELATING THERETO.

WHEREAS, the development, funding, and implementation of specified transportation projects will contribute to a safe and efficient use of Dorchester County's transportation system and will contribute to the well-being of the County's residents, businesses and economy; and

WHEREAS, the Dorchester County Council desires to address specific transportation needs of the County through the designation of specific transportation projects which include, among other things, construction, improvement and renovation of highways, roadways, streets, bridges, and other transportation related projects; and

WHEREAS, Dorchester County desires to address specific transportation needs of the County through the projects specified herein which will be funded from a one-cent (1%) special transportation sales and use tax, and other sources of funding that may become available; and

WHEREAS, Dorchester County desires to condition the imposition of a one-cent (1%) special transportation sales and use tax to fund specific projects provided herein upon the favorable vote of the qualified electors of Dorchester County; and

WHEREAS, Dorchester County desires to condition the issue of general obligation bonds

19

under the exemption provided in Section 14(6), Article X of the Constitution of South Carolina, 1895, so that revenues derived from the imposition of the sales and use tax may be pledged to the repayment of the bonds upon the favorable vote of the qualified electors of Dorchester County;

NOW, THEREFORE, BE IT ORDAINED AND ENACTED, by the County Council of Dorchester County, South Carolina, duly assembled and by the authority of the same as follows:

# SPECIAL TRANSPORTATION SALES AND USE TAX SECTION 1. AUTHORITY.

This Ordinance is enacted pursuant to the authority granted by S.C. Code §4-37-30 (1976, as amended) which provides in relevant part that the Dorchester County Council may, subject to approval by referendum, enact an ordinance imposing a sales and use tax not to exceed one-cent (1%) within Dorchester County for a single transportation project or for multiple transportation projects, for a specific period of time, to collect a limited amount of money; provided, however, the tax imposed by this Ordinance is conditioned upon the favorable vote of the qualified electors of Dorchester County by referendum to impose the tax and upon the favorable vote of the qualified electors of Dorchester County to authorize by referendum the issue of general obligation bonds under the exemption provided in Section 14(6), Article X of the Constitution of South Carolina, 1895, so that revenue derived from the imposition of the sale and use tax may be pledged to the repayment of bonds.

# SECTION 2. DEFINITION OF PROJECTS.

A. Subject to the favorable vote of the qualified electors of Dorchester County by referendum, a one-cent (1%) special transportation sales and use tax shall be expended for the design, engineering, construction and improvement of the highways, roadways, streets, bridges, and

Pg 2

other transportation-related projects and facilities, including, but not limited to, drainage facilities relating to highways, roadways, streets and bridges including jointly-operated projects of the type specified above of Dorchester County and the South Carolina Department of Transportation and projects operated by Dorchester County and other governmental entities including the South Carolina Transportation Infrastructure Bank as defined by law and payment of such sums as may be required in connection with the issuance of general obligation bonds so that revenues derived from the imposition of the special transportation sales and use tax may be pledged to the repayment of the bonds.

Subject to approval by referendum, a transportation sales and use tax will be imposed for a period of not more than twenty-five (25) years and further subject to approval by referendum, the issue of general obligation bonds supported by the tax in an amount of not more than \$125,000,000.00 for the following projects.

P3

#### SECTION 3. EFFECTIVE DATE AND DURATION OF TAX.

- A. If a one-cent (1%) special transportation sales and use tax is approved by a majority of the qualified electors voting in a referendum to be held in Dorchester County on November 2, 2004, such tax is to be imposed for a period not to exceed twenty-five (25) years or the length of the payment for the projects, whichever shall occur first.
- B. If a one-cent (1%) special transportation sales and use tax is approved by referendum, the tax is imposed effective the first of May, 2005. If the Dorchester County Election Committee fails to make a timely certification to the Department of Revenue, the imposition of the sales and use tax is postponed for twelve months.
- C. The anticipated year the tax will end is 2030. Amounts collected in excess of the required proceeds first will be applied, if necessary, to complete each project for which the tax was imposed. Any additional revenue collected above the specified amount will be applied to the reduction of debt principal of Dorchester County on transportation infrastructure debts only.

# SECTION 4. DUTY OF THE DORCHESTER COUNTY ELECTION COMMISSION.

The Dorchester County Election Commission shall conduct the referendum provided herein on November 2, 2004, pursuant to the election laws of this State, mutatis mutantis. The Dorchester County Election Commission shall certify the result of the referenda no later than November thirtieth (30th) after the date of the referendum to the Dorchester County Council and to the South Carolina Department of Revenue. The Dorchester County Election Commission shall include in the certification the maximum cost of the project or projects or facilities to be funded in whole or in part from the proceeds of the tax, the maximum time specified for the imposition of the tax, and the principal amount of bonds to be supported by the tax receiving a favorable vote. Expenses of the referendum must be paid by Dorchester County.

P36

#### SECTION 5. REFERENDUM

#### A. CONDUCT OF REFERENDUM

Upon receipt of this Ordinance, the Dorchester County Election Commission shall conduct the following referendum. A Referendum on the question of imposing a one-cent (1%) special transportation sales and use tax in Dorchester County and to authorize the issue of general obligation bonds under the exemption provided in Section 14(6), Article X of the Constitution of South Carolina, 1895, so that revenues derived from the imposition of the transportation sales and use tax may be pledged to the repayment of the bonds. The referenda must be held at the time of the next general election, to wit: November 2, 2004.

#### B. PUBLICATION OF THE REFERENDUM

The Commission shall publish the date and purpose of the referenda herein once a week for four (4) consecutive weeks immediately preceding the date of the referenda in a newspaper of general circulation in Dorchester County.

#### C. PUBLIC HEARING

A public hearing must be conducted at least fourteen (14) days before the referenda after publication of the notice setting forth the date, time, and location of the public hearing. The notice must be published in a newspaper of general circulation in Dorchester County at least fourteen (14) days before the date fixed for the public hearing.

## D. REFERENDUM QUESTIONS

A. Upon approval by the Dorchester County Election Commission, the form of the questions on the ballot to be used in the referenda shall be substantially set forth below. The format of the ballot may be changed to accommodate voting equipment, but the form of the question shall remain the same.

pg7

## QUESTION NUMBER 1

I approve a special sales and use tax in the amount of one-cent (1%) to be imposed in Dorchester County for not more than twenty-five (25) years to fund the following projects:

Construction and maintenance of highways, roads, streets, bridges, and road amenities such as sidewalks, curbs, gutter repairs and repairs to drainage facilities relating to highways, roads, streets and bridges, and other transportation-related projects as follows:

B 8

	Соттріет сопытистот of Berlin G. Myers Parkway from S.C. Route 165 to U.S. Route 17-A.	00.000
:	Apply require safety design, construct 6.6 miles, three (3) lane-passing lanes in sections and improve intersections at Jedburg (Road S-18-58) and Deming Way Road (S-18-789) on U.S. Route 78 from \$21,754,700.00 S.C. Route 165 to beginning of four(4) lane section in St. George. Total length 22.27 miles	700.007
i	Widen existing two (2) lane section to four (4) lanes with left and right turn lane on S.C. Route 642- Dorchester Road from Oakbrook just west of Road S-18-199 to U.S. Route 17-A. Total length 5.3 miles.	00.000
amodo.	Widen existing 24-foot payment to 28 foot and resurface U.S. Route 178 from U.S. Route 78 to the Orangeburg County Line. Total length 15.2 miles	206.00
szń.	Widen existing 24-foot pavement to 28 foot and resurface U.S. Route 15, from Gover to the Colleton County Line. Total length 3.4 miles	00.000,
zi.	Widen existing 20-foot pavement to 24 feet and resurface Road S-18-13, Central Avenue, including intersection improvements at Road S-18-59 (Parsons Road) and replacement of Brick Arch Culvert and realignment of roadway at Road S-18-215. Total length 6.7 miles.	,158.00
7-4	Improve intersection of Road S-18-339 (Gahagan Road) and S.C. Route 165-Berlin G. Myers Parkway.	,000.000
ψα	Widen Road S 18-22, Orangeburg Road from existing 20-foot pavement to 24-foot pavement and resurface from S.C. Route 642, Dorchester Road, to Berkeley County Linc. Include intersection improvements at Road S-18-35. Total length 9.39 miles.	,246.00
oi:	Resurface street and roads in and adjacent to the Town of Harleyville and repave and reconstruct deteriorated sections of concrete sidewalk to A.D.A. Standards. Total length of resurfacing - 9.11 miles. Total length of sidewalk Rehabilitation - 1.74 miles	,400.00
5	Resurface streets in the Town of Ridgeville and remove existing asphalt sidewalks and construct concrete sidewalks to A.D.A. Standards. Total length of sidewalks - 1.63 miles.	\$770,200.00

	GRAND TOTAL:	GRU	
Road at Indigo Fields Subdivision)	Intersection improvements (safety) S.C. Route 642 (Dorchester Road at Indigo Fields Subdivision)	22.	
J.S-18-62 (Ashley Phosphate Road)\$400,370.00	Lincoln Blvd. From S.C. Route 642 (Dorchester Road) to Road S-18-62 (Ashley Phosphate Road)	g: 4	
s to four (4) lanes with Center turning lanes - intersection alignment at Mikel Drive es. \$19,177,400.00	Widen S.C. Route 165 (Bacons Bridge Road) from two (2) lanes to four (4) lanes with Center turning lanes from end of four (4) - lane sections to S.C. Route 61. Includes intersection alignment at Mikel Drive (S-18-505) and Edisto Drive (S-18-260). Total length - 4.0 miles.	20.	
	Patriots Blvd. From Appian Way to Wescott	会	
merce Parkway	Old Fort Road - Oakbrook Elementary School to Palmetto Commerce Parkway.	<u>əc</u>	
00 000,000 8660,000 00	Future Drive, from American LaFrance to Wescott.		
: 26 from Circle C Ceinent Plant (o	Resurface and widen S.C. Route 453 at intersection of Interstate 26 from Circle C Ceinent Plant to Road S-18-50	16.	
and resurface and improve 8.47 mules	Resurface and improve 0.93 mile of Industrial Road, (S-18-194) and resurface and improve 8.47 miles of road S-18-84.	(g-)	
DDOT) roads \$31,558,550.00	Pave 260 miles of dirt roads (unimproved) County and State (SCDOT) roads.	ਚੂ <u>ਂ</u> —	
- Dorchester Road at Robert Bosch Plant \$200,000.00	Traffic Study and intersection improvements on S.C. Route 642 - Dorchester Road at Robert Bosch Plant.	<u></u>	
on Road (S-18-236). Est. Length 1.2 nules \$3,000,000.00	Extend Old Fort Drive (S-18-662) from Old Fort Estates to Ladson Road (S-18-230). Est. Length	크	Ber
corge. Total length of resurfacing -6-18 miles\$868,400.00	Resurface streets and roads in and adjacent to the Town of St. George. Total length of resurfacing	e James pë Karrasi	

[ | YES

#### QUESTION NUMBER 2

I approve the issuance of not exceeding \$125,000,000.00 of general obligation bonds of Dorchester County, maturing over a period not to exceed twenty-five (25) years to fund the projects.

[ ] YES

[ ] NO

#### SECTION 6. IMPLEMENTATION OF PROJECT PLAN.

It is the intent of the County Council that the projects shall be implemented as described in Section 2, however, the Council recognizes that the implementation of the Projects Plan may vary because of circumstances such as the availability of funds, increasing costs, environmental matters, weather, cash flow, and unforseen conditions which change the scope of an item(s) contained in the Project Plan(s). Accordingly, the County Council of Dorchester County retains and will exercise the power to amend or repeal all or any part of this ordinance at any time.

#### SECTION 7. IMPOSITION OF TAX SUBJECT TO REFERENDUM.

The imposition of a one-cent (1%) special transportation sales and use tax in Dorchester County and the issuance of general obligation bonds is subject in all respects to the favorable vote of a majority of qualified electors casting votes in a referendum on the question of imposing a one-cent (1%) special transportation sales and use tax in Dorchester County and to authorize the issue of general obligation bonds in a referendum to be conducted by the Dorchester County Election Commission on November 2, 2004, and the favorable vote of a majority of the qualified electors voting is such referendum shall be condition precedent to the imposition of the one-cent (1%) special transportation sales and use tax pursuant to this Ordinance.

#### SECTION 8. EFFECTIVE DATE.

This Ordinance becomes effective upon third and final reading of the Dorchester County Council.

#### SECTION 9. SEVERABILITY.

If any section, phrase, sentence or portion of this Ordinance is, for any reason, held or deemed to be invalid or unconstitutional by any court of competent jurisdiction, then such section, phrase, sentence or portion shall be deemed separate, distinct and an independent provision and shall not affect the remaining portions thereof.

12

F8:58-90 F4:884 - F7 F7 F7 F7 F7 P

Adopted this
By: Randy Scott, Chairman
ATTEST.
Sandy Lawley, Clerk to Council

# Cooperative Intergovernmental Agreement between The Dorchester County Sales Tax Transportation Authority and the South Carolina Department of Transportation For The Dorchester County Sales Tax Transportation Projects

THIS AGREEMENT is made this <u>29</u> day of <u>JUNE</u>, 2006, by and between the Dorchester County Sales Tax Transportation Authority, hereinafter referred to as Authority, and the South Carolina Department of Transportation, hereinafter referred to as Department.

#### WITNESSETH THAT:

WHEREAS, the Authority and the Department desire to work together in the planning and implementation of the projects described in Local Question Number 1 on the November 2, 2004 Dorchester County ballot; and,

WHEREAS, the Authority is a body politic with all the rights and privileges of such including the power to contract as necessary and incidental powers to carry out the Authority's functions covered under this Agreement; and.

WHEREAS, the Department is an agency of the State of South Carolina with the authority to enter into contracts necessary for the proper discharge of its functions and duties; and,

WHEREAS, the Authority and the Department have agreed to work together on the Dorchester County Sales Tax Transportation Projects,

NOW THEREFORE, in consideration of the several promises to be faithfully performed by the parties hereto as set forth herein, the Authority and the Department do hereby agree as follows:

#### I. GENERAL RECITALS:

#### A. Purpose

The purpose of this work is to construct and improve transportation facilities throughout Dorchester County as specified in Local Question Number 1 on the November 2, 2004 Dorchester County ballot.

#### B. Description of Work

The proposed projects are as listed in Attachment "A". The projects listed in Attachment "A" are hereinafter referred to as the "Project(s)" and the

collective group of Projects are hereinafter referred to as the "Program". The exact scope of each individual Project shall be determined by the Authority during the planning phase of each Project. The Authority shall carry out the specific activities necessary to implement and construct each Project, which includes planning, design, right of way acquisition, construction and other associated coordination and administration activities, unless noted otherwise herein.

#### C. Scope of Work

The scope of the Program has been set forth in Local Question Number 1 on the November 2, 2004 Dorchester County ballot. Nothing contained in this Agreement shall be construed to require the Authority to undertake or complete any particular Project in the Program. Those obligations shall be solely governed by the actions of the Dorchester County Council and applicable State law.

#### II. COMMUNICATIONS:

- A. The Authority and Department agree that regular and thorough communication about this work is essential to the effective execution of the Projects. The Authority and Department further agree that each party will strive to communicate at both the management level and staff level.
  - 1. The Chairman of the Authority Board and the Chairman of the Authority's Technical Committee shall meet with the Program Manager from the Department on a monthly basis.
  - 2. Additional coordination meetings will be planned and mutually agreed upon as necessary to the coordinate the work.
- B. The Department will provide such technical support and advice as requested by the Authority to assist in the planning and execution of the Projects.

#### III. OBLIGATIONS OF DEPARTMENT:

The Department shall act as agent for the Authority in the review and coordination of documentation required under the implementing regulations of the National Environmental Policy Act of 1969, 23 C.F.R. §771, et seq. The Department agrees to expedite the review and approval of necessary environmental documentation as it applies within the Department's authority. The Department further agrees to use its best efforts to coordinate with the Federal Highway Administration (FHWA) on behalf of the Authority to expedite the approval by FHWA of required environmental documentation.

A. To the extent permitted by existing South Carolina law, the Department hereby assumes complete responsibility for any loss resulting from bodily

injuries (including death) or damages to property, arising out of any negligent act or negligent failure to act on the Department's part, or the part of any employee or agent of the Department in the performance or participation in the work undertaken under this Agreement.

B. Upon final completion of Projects on the state system, the Authority agrees to assign a right of entry or other property rights necessary for the Department to maintain the Project until such time as all rights of way and other property rights are turned over to the Department after the completion of the Project. The Department agrees to accept Projects on the state system for maintenance within 30 days once all obligations of the Authority have been completed as outlined in Section V.F.5 of this agreement. Work completed on County Roads will be maintained by the County.

#### IV. OBLIGATIONS OF THE AUTHORITY:

- A. To the extent permitted by existing South Carolina law, the Authority hereby assumes complete responsibilities for any loss resulting from bodily injuries (including death) or damages to property, arising out of any negligent act or negligent failure to act on the Authority's part, or the part of any employee of the Authority in performance of the work undertaken under this Agreement.
- B. The Authority shall provide or cause to be provided all services necessary for the execution of necessary activities for the planning and execution of each Project in the Program, unless noted otherwise herein.
- C. The cost of the Program shall be borne solely by Dorchester County unless additional funding is secured through the Department or other sources or as otherwise provided for in this agreement.

#### V. GENERAL PROVISIONS:

#### A. Conformance:

All work shall be designed and constructed in conformance with the American Association of State Highway and Transportation Officials (AASHTO) manual entitled "A Policy on Geometric Design of Highways and Streets – 2001", the Manual on Uniform Traffic Control Devices (MUTCD), the Department's current edition of the "Highway Design Manual", "Preconstruction Survey Manual," all SCDOT directives and instructional bulletins, or other standards officially adopted by the Department, and the current edition of the Department's "Standard Specifications for Highway Construction" except as noted otherwise in this agreement. The current edition shall be the current edition as of the beginning of the design work for each Project. Where there is a significant delay in the completion of the design of a Project, the most current specifications may be incorporated into the contract documents. The Authority and the Department understand that the Projects

must be completed within the financial constraints established by the approved public referendum for the Program and adherence to all Department policies and standards may not be possible within the financial constraints of the Program; and, if the Authority desires to deviate from the provisions of the Department's "Highway Design Manual", or other Department standards or policies, the Authority shall submit a description of the deviation to the Department for review and concurrence. The Department shall respond to the Authority within 30 business days of the time the Authority submits the request for review. The Authority shall perform all design services in accordance with State and Federal statutes and regulations, and standards established by AASHTO. Should the Authority and the Department be unable to resolve any issue related to the design or deviations from the applicable standards, the State Highway Engineer will make the final decision for roads that are to remain in the state system for maintenance.

#### B. Planning Activities

The Authority shall consider each Project and shall make a determination as to the exact scope of the proposed improvement. In this planning phase, the Authority shall consider the following aspects of the Projects in determining the scope of the proposed improvements:

- -Public involvement
- -Funding
- -Environmental considerations including determination of necessary environmental documentation
- -Traffic requirements for the Projects based on design year traffic projections for the design year 20 years beyond the scheduled construction date of the Project. For example, a scheduled construction start in 2005 would yield design year traffic projections for design year 2025. Where available, the local CHATS/BCD traffic projections would be supplied by the Department for use in these planning activities. Where these CHATS/BCD traffic projections are not available, the Authority will make traffic projections based on standard industry methodology for the appropriate design year as indicated above.
- -Right of way issues and impacts
- -Constructability
- -Other issues impacting the planning and execution of the work as deemed appropriate and beneficial to the Authority

The Authority will also carry out their work or services in compliance with all applicable Federal, State, and local environmental laws and regulations, and shall monitor and oversee each Project for such compliance. This responsibility shall include:

1. Complying with those stipulations and conditions under which the Department received approval of applicable environmental documents and

permits. The Authority will ensure compliance with all secured permits. The Authority will be the sole party responsible for resolution of any enforcement actions as a result of non-compliance with permit conditions and requirements to the extent that the Authority or its agents were responsible for such breach or action causing the enforcement action.

- 2. Complying with applicable laws and regulations relating to potential or actual hazardous materials that may be encountered in the course of implementing the Project.
- 3. Carrying out all required social, economic, and environmental studies required by law, and
- 4. Make all necessary modifications to approved permits as required by law.

The Authority recognizes that the Department and/or the FHWA or other agencies may have final review and approval authority for the environmental documentation required under the implementing regulations of the National Environmental Policy Act of 1969, 23 C.F.R. §771, et seq. The Authority will be responsible for the preparation of necessary permit applications required by any governmental agency that are necessary to complete the Projects and will coordinate and negotiate with the agency to secure the permits. All work performed must be in accordance with the Department's Environmental Consultant Scope dated June 14, 2005 and any amendments thereafter. Where required by law, the Authority shall submit all permit applications as agent for the Department and applications shall be in the name of the Department. The Authority will comply with any regulatory agency requirements, and be responsible for resolution of any enforcement actions that may arise as a result of non-compliance with regulatory agency requirements. conditions set by the regulatory agencies must be reviewed and approved by the Department for all roads in the state system.

Upon approval of the Department and other applicable regulatory agencies, Dorchester County may use credits from environmental mitigation banks controlled by or developed for use by the Department. If credits are used by the County from a mitigation bank controlled by or developed for use by the Department, the Authority will pay to the Department the costs of these credits as mutually agreed upon by the County and the Department.

The Authority shall conduct required public involvement meetings for each Project in accordance with NEPA regulations. In addition, non-mandatory public meetings may be held to discuss Project issues if desired by the Authority. The Authority shall notify representatives of the Department in advance of all meetings and shall notify other representatives from state, federal, and resource agencies as required. Projects shall not be advanced to right of way acquisition and/or construction phases until final approval of environmental documentation is obtained.

#### C. Design Activities

Design of the Projects will be the responsibility of the Authority except as provided for otherwise in this agreement.

- 1. Since availability of State or Federal funding has not been determined, and since it is the Authority's desire to proceed with certain aspects of the Projects, the Department shall assign File Numbers and Project Numbers to all Projects for tracking purposes. The Authority shall use these numbers on all right of way instruments, plans, and permits as applicable.
- 2. All Project surveys related to the setting of horizontal control, vertical control, mapping, and aerial photography will comply with the Department's current edition of the "Preconstruction Survey Manual".
- 3. All structural components of the Projects shall comply with the AASHTO Standard Specifications for Highway Bridges, 16<sup>th</sup> Edition, 1996, including the latest Interim Specifications thereto. Bridge structures shall be designed with the LRFD criteria. This will include all seismic requirements in accordance with these AASHTO criteria.
- 4. Upon completion of the work, the Authority shall certify that the contract documents have been prepared in conformance with the provisions of Items 1, 2, and 3 above. The Authority shall require that all construction plans and specifications be sealed by a South Carolina registered professional engineer.
- 5. For federally eligible projects that are potentially funded in whole or in part by the Department or FHWA, all design services shall comply with all applicable federal and state statutes and regulations from the commencement of the project. In the event that state or federal funding becomes available for one or more of the Projects during the course of the Program, and in the event that the Authority should desire to utilize these funds, the parties shall cooperate with regard to amendments to this Agreement that may be required to secure that funding. Such amendments will provide for policies and procedures including direct Department administration or assistance with administration of the Project that would be most advantageous in securing that funding.
- 6. Pavement designs will be developed based on ten-year traffic projections. The base year for these projections will be the scheduled date that construction is anticipated to begin. The Authority will use SCDOT's "Pavement Design Guidelines" dated February 2003 for determination of proposed pavement structure, amended as necessary to include current SCDOT materials specifications. The Department's Office of Materials and Research shall approve the pavement design on roads within or

intended for the state system and shall respond to the Authority within 30 business days of the time the Authority submits the pavement design for review.

- 7. The Department will provide reviews of the design plans and other contract documents and provide written comments to the Authority. Plans or other design documentation will be sent to the Department at the following stages of the Project: concept, preliminary, right of way and final design. Design reviews will be accomplished by the Department and review comments will be returned to the Authority within 30 business days of the time the Authority submits the review documents to the Department. The Authority will notify the Department at least two weeks in advance of the submission of documents to be reviewed. Should the review comments not be returned within the designated period, the Authority is not required to consider the comments in the revisions to the plans. Comment or failure to comment by the Department shall in no way relieve the Authority or its agents of any responsibility in regard to the Project. Projects on state maintained roadways and/or those receiving state or federal funds shall not be advanced to R/W or construction until written authorization is provided by the Department. The Department's written "authority to proceed" with construction shall serve as approval of right of entry and encroachment by the Department for construction of the Project by the Authority. The Department agrees to provide written notice of "authority to proceed" or review comments for the final plans within 30 business days of the time the Authority submits the final plans for review.
- 8. In the event that any Project cost exceeds \$25 million and federal funding is sought by the Authority through the Department, the Authority shall perform a value engineering analysis as required by 23 C.F.R. Part 627.

#### D. Utility Activities

- 1. Utility relocations will be paid based on prior rights. Where a utility establishes a prior right of occupancy in its existing location, the Authority will be responsible for the cost of that relocation, including all real and actual costs associated (engineering, easements, construction, inspections, and etc.). Prior Rights may be established by the following means:
  - a. The Utility holds a fee, an easement, or other real property interest, the taking of which is compensable in eminent domain.
  - b. The Utility occupies Department right of way, and per an existing agreement with the Department, is not required to relocate at its own expense.

- 2. Where the utility cannot establish a prior right of occupancy, the utility will be required to relocate at its own expense. However, in some cases, the Authority may elect to use Program funds for all or part of such utility relocation costs.
- 3. Utility work will be in coordinated and executed in accordance with Chapter 5 of the SCDOT Design Manual and Section 105.6 of the SCD OT construction manual.
- 4. If Federal funds are used for utility relocations, the Authority shall comply with the applicable State law and the Federal Code (23 CFR 645 A and B) for those utility relocations.
- 5. Utilities to remain in SCDOT rights of way, or to be relocated to a point within SCDOT rights of way, shall be in accordance with SCDOT's "A Policy for Accommodating Utilities on Highway Rights of Way."
- 6. The Authority will honor the terms of any pre-existing agreements between SCDOT and a utility owner.
- 7. The Authority will provide utility deliverables as defined in Section VI-E.

#### E. Right of Way Acquisition Activities

1. The County shall acquire all right-of-way necessary for highway purposes in its own name. Acquisition of rights-of-way to be turned over to SCDOT and rights-of-way for projects that may or will be using federal funds shall be acquired in accordance with the United States Uniform Relocation Assistance and Real Property Acquisition Policies Act of 1970, as amended, P.L. 91-646, 42 U.S.C. §§4601 et seq., and regulations thereunder, 49 C.F.R., Part 24 and the South Carolina Eminent Domain Procedures Act. Title instruments acquired on those routes shall be documented on SCDOT standard forms. The County shall acquire right of way title in fee simple for any Project that utilization of federal funding is contemplated. Right-of-way limits shall be set according to standard SCDOT practices, utilizing the SCDOT Highway Design Manual and the SCDOT Road Design Plan Preparation Guide. These limits shall encompass all pertinent highway facilities and structures necessary for the construction and maintenance of the roadway. With respect to the acquisitions:

#### The Authority Shall for Federally Eligible Projects

 a. Perform title searches for properties to be acquired and provide SCDOT a Certificate of Title signed by a South Carolina attorney.
 Preliminary title abstracts must be provided prior to property being appraised.

- b. In accordance with SCDOT's Appraisal Manual, provide an acceptable appraisal for each tract by an appraiser from SCDOT's approved appraisal list. All contracts for appraisals shall obligate the appraiser to provide court testimony in the event of condemnation. The Authority shall obtain appraisal reviews complying with technical review guidelines of the Appraisal Manual and make a recommendation of just compensation. The Appraisal reviewer shall be approved by the SCDOT. The reviewed appraisal must be approved by the SCDOT's right-of-way representative prior to the offer to purchase being made to the Landowner.
- c. Secure approval from the SCDOT's right of way representative for any settlement above the approved appraisal.
- d. Titles shall be in fee simple absolute by recordable warranty deeds unless otherwise approved by SCDOT. All titles shall be recorded in the land records of Dorchester County.
- e. In the event of condemnation the necessary documents as required by the Eminent Domain Procedures Act, S.C. Code Ann. §§ 28-2-10 et. seq., will be prepared and the County will utilize its Eminent Domain authority to acquire title. The Authority will provide legal counsel. Condemnation shall be by way of trial after rejection of the amount tendered as provided in Code § 28-2-240.
- f. Retain all records dealing with property acquisition and all other costs associated with this project for 3 years after the final phase of construction work on the Project. The County or its authorized representative upon request will make such records available for audit and review.
- g. The Authority is responsible for establishing and maintaining Quality Control and Quality Assurance procedures for the entire right of way acquisition process.
- h. Provide relocation assistance in accordance with the SCDOT's Relocation Manual. All relocation housing payment offers shall be approved by the SCDOT prior to being offered to displacees. The Authority shall issue 90 and 30-day notices of displacement in accordance with State and federal guidelines. The Authority shall be responsible for the disposition of all identified improvements being acquired on the Project prior to the obligation date of the construction. The Authority shall furnish SCDOT with a list of all surplus properties that are purchased on a Project that are to be conveyed to it. Surplus property is defined as property not needed for current or planned future projects. Proceeds received from the sale of surplus property

- shall be distributed based on the funding source used to secure the property.
- i. Establish specific milestone dates for the different phases of the right-of-way acquisition and provide bi-monthly reports indicating the status of each individual parcel.
- j. Provide a Right-of-Way Certification in a form acceptable to SCDOT insuring that all property necessary for construction of the Project has been secured and that all displacees have been relocated prior to advertising for construction bids.

#### The Department Shall for Federally Eligible Projects:

- a. Designate a right-of-way representative to approve offers of just compensation as well as any settlements above the approved appraisal amounts.
- b. The right-of-way representative will provide approval for all relocations benefits for those displaced by the project.
- c. Provide approval of the Right-of-Way Certification and authorization to proceed to construction.

#### F. Construction Activities

- 1. The Authority will construct the Projects in conformance with the technical sections of the Department's Standard Specifications for Highway Construction and related AASHTO standards as called for in the construction contract documents. The Authority must obtain approval from the Department if there is a circumstance where there may be any significant deviation from the contract documents.
- 2. The Authority and the Department agree to conduct a final inspection of the completed Project prior to acceptance of the work by the Department.
- 3. To the extent applicable, materials shall be procured in accordance with Dorchester County Procurement Procedures and in conformance with the S.C. Code Ann. §§ 11-35-10 et seq., as amended, Department standard policies, and applicable Federal (23CFR635) and State statutes and regulations.
- 4. The Authority shall provide administrative, management, Quality Control, and other services sufficient to provide certification to the Department that the construction and the materials used for construction are in conformance with the specifications set forth in the contract documents. The inspectors and/or engineers performing Quality Control or other inspections shall be certified and/or licensed in South Carolina. The

Authority shall ensure testing is performed based on project quantities in accordance with the Department's Construction Manual.

- 5. The Authority shall coordinate with the Department during the construction of the work. When the Authority concludes that all aspects of the Project have been properly and fully performed and the work is substantially complete, the Authority shall notify the Department of the date for final inspection of the work. The Authority and the Department shall jointly conduct the final inspection and develop a Final Project Punchlist, list of items that need remedial action, if necessary. As used herein, "Substantial Completion" shall mean when an entire road or other transportation facility is ready for safe use by the public. The Authority shall require that the deficiencies identified on the Final Project Punchlist are appropriately addressed and shall advise the Department in writing of the completion of those actions. The date of this notice shall then become the date of Final Completion. If the Project is on the state system, the Department agrees to accept the Project for maintenance within 30 days of the date the Final Completion notification is sent to the Department with exception to those items listed by the Authority until completed. See section 105.5, A & B of the SCDOT Standard Specifications and section 110.5 of the SCDOT Construction Manual.
- 6. The Department shall conduct Quality Assurance (QA) services on all construction projects on state maintained roadways. The costs for these services shall be part of the total project cost. The Department shall invoice the Authority for reimbursement. QA testing shall be performed as defined by the Department based on Project quantities in accordance with the Department's Construction Manual. The Department shall provide the test results of the testing to the Authority. Where materials tested do not meet specification requirements, the Authority will be notified within three days of the tests being completed. The Authority and the Department will work together to coordinate QA services.
- 7. To facilitate the coordination of construction activities and to ensure that the work is constructed in accordance with the applicable provisions, the Authority and the Department agree as follows:
  - a. Weekly Project field reviews will be made by the Authority and the Department's construction representatives to discuss project status, mutual concerns and construction issues.
  - b. Contract documents will be furnished to the Department so that QA testing can be planned and performed.
  - c. Copies of test results will be submitted to the Department so test data and results can be coordinated. Periodic reviews of test reports and summaries will be made by the Department.

- d. Project traffic control reviews for safety and specification compliance will be made and documented on the daily report by the Authority.
- e. Erosion control reviews will be made on a schedule as required in the NPDES General Construction Permit. Erosion Control reviews will be made in accordance with the Department's Supplemental Specification on Seeding and Erosion Control Measures dated August 15, 2001. Observations will be documented on the Department's Erosion Control form. The Authority will apply for and acquire all necessary land disturbance permits such as the NPDES General Construction Permit in the name of the County. The Authority will comply with any NPDES requirements, and be responsible for resolution of any enforcement actions that may arise as a result of non-compliance with NPDES requirements.
- 8. The Authority shall obtain SCDOT concurrence prior to awarding any contract involving state or federal funding. The Authority will include the required Federal Aid Contract Provisions for all contracts that will or may use federal funding.

#### VI. OTHER PROVISIONS:

#### A. Maintenance of Traffic

The Authority shall require that its contractors keep open to traffic all existing State highways while they are undergoing improvements except for temporary construction detours or closures and shall be responsible for maintaining the entire section or sections of highway within the limits of the work being performed from the time its construction contractor is issued the Notice to Proceed until the Project is delivered to the Department under the terms of this Agreement. Traffic control activities shall be in accordance with the MUTCD, the SCDOT District 6 Daytime Lane Closure policy (current edition), and the Department's standard guidelines and standard drawings for maintenance of traffic in a work zone.

#### B. Maintenance of Projects

- 1. The Authority shall accept responsibility for normal maintenance of the roadway within the Project limits during construction.
- 2. The Department shall accept responsibility for normal maintenance of the roadway within the Project limits once the Project has been constructed and accepted by the Department as described in Section V.F.5. above.

#### C. <u>Tie-in Agreements</u>

Where the limits of the Projects meet or overlap into the project limits established for projects that are or will be executed by the Department before

the completion of that individual Authority Project, the Authority and the Department will develop agreements to outline provisions that would be beneficial to both the Authority Projects and the Department projects with respect to funding, traffic control, improved safety for the traveling public, coordination of drainage systems, or other design or construction considerations. These agreements will stipulate the funding implications of such provisions and the responsible parties thereof.

#### D. Encroachment Rights

The Department shall deliver possession of its highways to the Authority in the same manner and under the same terms it does to highway contractors working under contract with it and hereby grants encroachment and access rights to the right of way and easements along the proposed Project corridors as set forth below. This possession shall be delivered after approval of the final construction plans as outlined below.

- 1. When a construction Project has been awarded by the Authority, the Authority will notify the Department of the anticipated Notice to Proceed date for the contract. After written approval of the final construction plans by the Department as outlined in Section V.C.7 above and on the Notice to Proceed date for construction, the Authority and/or its agents will assume maintenance responsibilities for the Project.
- 2. Where applications for encroachment permits with regard to any segment of road covered by the Program are received by the Department, it will forward those applications to the Authority within 10 business days of receipt for review to assure that those proposed improvements described in the permit applications will not conflict with the Project plans. The Authority shall review the applications and return comments within 10 business days.

From and after execution of this Agreement, the Department hereby grants the Authority access to the Project corridors for the purposes of gathering field information necessary for accomplishing the planning, design, and right of way aspects of the Program. The County will publish an Eminent Domain notice for the Projects in accordance with the Eminent Domain Act Section 28-2-70(c).

#### E. Close-out Documents

Upon completion of the Projects, the Authority will provide the following Project documentation to the Department.

#### 1. Planning documents

a. Copies of required environmental documents such as Environmental Assessments

#### 2. Design documents

- a. As described elsewhere in this agreement
- b. Final Project plans suitable for delivery and recording pursuant to S.C. Code §57-5-570 (1991)
- c. Electronic files of the Final Project plans as described in the Department's "Road Design Reference Material for Consultant Prepared Plans".
- d. Final Stormwater Reports

#### 3. Right of way documents

- a. Appraisals
- b. Title search information
- c. Deeds sufficient to convey to the Department the additional highway right of way acquired by the County and the Authority. The quality of title shall be the same as acquired from the landowner by the County and the Authority.
- d. Correspondence with property owners
- e. Diaries or agents worksheets related to the acquisition of right of way

#### 4. Construction documents

- a. As-built drawings. In addition to those documents set forth elsewhere in this Agreement, the Authority shall provide, within 90 days after Final Completion, two marked-up sets of final construction drawings reflecting the as-built condition of each Project based on information provided by the construction contractor and verified by the Authority. "As-built" plans must be drawn to scale, and be based on the project survey stationing. These plans will include as-built information for utilities. These plans will be sufficient to establish the precise location of all utilities and appurtenances as well as provide key information for future determination of the extent of prior rights. "As-built" utility plans must include at a minimum the following:
  - Survey centerline, and existing roadway centerline if different, with labeled stationing.
  - Existing and new right of way lines, and County easement lines
  - Final location of utility lines and appurtenances
- b. Test reports
- c. Daily construction diaries

#### 5. Other documents

a. Assignments to the Department of all contractors' payment and performance bonds in connection with the Project or Consents of Surety on the Department's standard form.

- b. Releases, affidavits or other proof of payment to indicate full payment of all claims by contractors, their subcontractors or suppliers.
- c. All permits of government regulatory agencies

#### F. Certifications

Upon final completion of each Project, the Authority will provide a letter to the Department stating the following:

The Authority has provided construction oversight and material for <u>Name of Project</u>. The workmanship and materials used in the construction of the Project are in conformance with the contract documents."

#### G. Warranty

- 1. The Authority warrants that it will perform the work necessary under this agreement in accordance with the standards of care and diligence normally practiced in the transportation industry for work of similar nature. To the extent the Authority's construction contractor warranties are obtained in connection with any Project intended to be turned over to the Department, the Authority shall assure that those warranties are assignable.
- 2. The Authority shall take all steps necessary to transfer to the Department any manufacturer or other third party warranties of any materials or other services used in the construction of a Project.

#### VII. Miscellaneous General Provisions:

#### A. Disputes

The Authority and the Department shall cooperate and consult with each other with respect to those Projects intended to be turned over to the Department for maintenance to the extent set forth herein and may utilize the Issues Escalation and Dispute Resolution Process included as Attachment "B" to determine the appropriate person(s) and timeframe to resolve issues that arise. In the event that a dispute arises, the following procedures will be used to resolve the matter.

Any dispute or claim arising out of or related to this Agreement shall be submitted for resolution under the procedures outlined in Attachment "B". Within 90 days of the date of this Agreement, an ad hoc board, the Dispute Resolution Board, will be selected pursuant to the procedures identified below. The Dispute Resolution Board will consist of two members of the Authority and two members of the Department. These four members shall choose a fifth member employed neither by the Authority or the Department. This fifth member shall be a mediator certified in the State of South Carolina. The cost for the mediator shall be shared equally between the Authority and

the Department. The board shall be empanelled for the entire duration of this Agreement and shall hear all disputes between the Authority and the Department relating to this Agreement that cannot be resolved through the normal resolution process outlined in the Issues Escalation chart. Exhaustion of this Dispute Resolution Process is a condition precedent to the filing of a lawsuit. Any lawsuit arising out of or relating to this Agreement shall be filed for non-jury proceedings in Dorchester County, South Carolina.

#### B. Successors/Assigns

The Authority and the Department each binds itself, its successors, executors, administrators, and assigns to the other party with respect to these requirements, and also agrees that neither party shall assign, sublet, or transfer its interest in the Agreement without the written consent of the other.

#### C. Disadvantaged Business Enterprises

The Authority will provide opportunities for Disadvantaged Business Enterprises as required by state or federal laws or regulations. The Authority will coordinate with SCDOT's DBE Office when establishing goals for specific projects that include Federal Funding. The parties hereto and their agents shall not discriminate on the basis of race, color, national origin or sex in the performance of this Agreement or the work provided for herein. Where required the parties hereto and their agents shall carry out applicable requirements of 49 C.F.R. Part 26 in the administration of this Agreement.

#### D. Enforceability

All of the terms, provisions and conditions of this Agreement shall be binding upon and enforceable by the parties, their respective elected officials, legal representatives, agents and employees and their respective successors.

#### E. Amendment

This Agreement may be amended or modified only by a written document, which has been signed by the parties hereto, or by their duly authorized officials. The Authority, or its authorized agent, shall agree to hold consultations with the Department as may be necessary with regard to the execution of supplements to this Agreement during the course of the Program for the purpose of resolving any items that may have been unintentionally omitted from this Agreement or arise from unforeseen events or conditions. Such supplemental agreements shall be subject to the approval and proper execution of the parties hereto. No modifications or amendments to this Agreement shall be effective or binding upon either party unless both parties agree in writing to any such changes.

#### F. Waiver

No waiver of a breach of any of the covenants, promises or provisions contained in this Agreement shall be construed as a waiver of any succeeding breach of the same covenant or promise or any other covenant or promise thereof. In no event shall any failure by either party hereto to fully enforce any provision of this Agreement be construed as a waiver by such party of its right to subsequently enforce, assert or rely upon such provision.

#### G. Governing Law

This Agreement shall be governed by the laws of the State of South Carolina, and by execution of this Agreement, the parties consent to the exclusive jurisdiction of the courts of Dorchester County, South Carolina, for resolution of any dispute arising hereunder.

#### H. Severability

In the event that any part or provision of this Agreement shall be determined to be invalid and/or unenforceable, the remaining parts and provisions which can be separated from the invalid and/or unenforceable provision or provisions shall continue in full force and effect.

#### I. Captions

The captions or headings herein are for convenience only and in no way define, limit or describe the scope or intent of any provisions or sections of this Agreement.

#### J. Notices

All notices pertaining to this Agreement shall be in writing and addressed as set forth below, and shall be deemed properly delivered, given or served when (i) personally delivered, or (ii) sent by overnight courier, or (iii) three (3) days have elapsed following the date mailed by certified or registered mail, postage prepaid.

Notices to Authority:

Mr. Marshall Murdaugh PO Box 96 St. George SC 29477

#### Notices to Department:

South Carolina Department of Transportation Attn: David A. Kinard, Program Manager 6355 Fain Boulevard North Charleston, South Carolina 29406

#### K. Further Documents

Each party will, whenever and as often as it shall be requested by another party, promptly and within a reasonable time, execute, acknowledge and deliver, or cause to be executed, acknowledged and delivered such further instruments or documents as may be necessary to carry out the intent and purpose of this Agreement.

#### L. Assignment

Except as otherwise provided by applicable law, this Agreement may not be assigned by either party without the written consent of the other party.

#### M. No Third-party Beneficiaries

No rights in any Third-party are created by this Agreement, and no person not a party to this Agreement may rely on any aspect of this Agreement, notwithstanding any representation, written or oral, to the contrary, made by any person or entity. The parties hereto affirmatively represent that this Agreement is made solely for the benefit of the parties hereto and their respective successors and assigns and not for the benefit of any Third-party who is not a signature party hereto. No party other than the signature parties and their respective successors and assigns hereto shall have any enforceable rights hereunder, or have any right to the enforcement hereof, or any claim for damages as a result of any alleged breach hereof.

#### N. Multiple Counterparts

This Agreement is executed in multiple counterparts, each of which shall be deemed an original but all of which collectively shall constitute one and the same Agreement.

#### O. Prior Agreements, Entire Agreement

All obligations of the parties, each to the other, relating to the subject matter of this Agreement, contained in any other document or agreement or based on any other communication prior to the execution of this Agreement have been satisfied or are superseded by this Agreement. This Agreement constitutes the entire agreement between the parties relating to the subject matter hereof.

This Agreement, with the Appendices hereto, sets forth the full and complete understanding of the parties as of the date first above stated, and it supersedes any and all agreements and representations made or dated prior thereto.

The parties make no representations, covenants, warranties or guarantees, express or implied, other than those expressly set forth herein. The parties' rights, liabilities, responsibilities and remedies with respect to the services

provided for in this Agreement shall be exclusively those expressly set forth in this Agreement.

#### P. Reviews and Approvals

Any and all reviews and approvals required of the parties herein shall not be unreasonably denied, delayed or withheld.

IN WITNESS WHEREOF, the parties hereto have caused this Agreement to be executed by their duly authorized representative the day and year first above written.

SIGNED, SEALED AND DELIVERED IN THE PRESENCE OF:

**AUTHORITY** 

By: 11/11. Mull.

Authority Chairman

Attest: Jason Ward

Dorchester County Administrator

SIGNED, SEALED AND DELIVERED IN THE PRESENCE OF:

SOUTH CAROLINA DEPARTMENT OF

TRANSPORTATION

Tony L. Chapman

State Highway Engineer

RECOMMENDED:

— Mo Denny

Deputy Director of Finance and Administration

Berlin G. Myers, Mayor

Council Members:
Ricky Waring, Mayor Pro Tem
Howard Bridgman
Aaron Brown
Mike Dawson
Bob Flowers
Chris Sieber



Town Administrator
Dennis P. Pieper
Director of Operations
Charles R. Miller
Asst. Town Administrator
Lisa L. Wallace
Town Attorney
Kelly Knight Byrd

November 13, 2006

Mr. Don Leonard, Chairman South Carolina Department of Transportation P.O. Box 191 Columbia, SC 29202

Re: Letter of Support for Dorchester County Application for Financial Assistance from the South Carolina Transportation Infrastructure Bank

#### Dear Chairman Leonard:

r.q

As the longtime mayor of the town of Summerville and a local businessman, I have witnessed great growth in the greater Summerville and Dorchester County area. With this phenomenal growth, traffic has become a major concern to the town of Summerville and Dorchester County as residential, retail, and commercial development has come to our area.

As the epicenter of Dorchester County development, Summerville and all of its major transportation corridors including, US Highway 78 (N. 5<sup>th</sup> Street), US 17A (Main Street/Boone Hill Road), SC Highway 165 (Berlin G. Myers Parkway/Bacons Bridge Road), and Orangeburg Road, and SC Highway 642 (Dorchester Road) are becoming overrun with traffic.

Dorchester County and its municipalities, including Summerville, recognized the need to enhance our transportation system and in May of 2004 the Dorchester County Citizens Committee was formed and appointed by Dorchester County Council and the municipal councils of Dorchester County to assess highway construction and maintenance needs for all Dorchester County Roads except interstates 26 and 95. Through this process, the Citizens Committee identified 22 road projects that should be undertaken.

This list of projects, along with a one-cent (1¢) proposed sales tax increase, was presented to the Dorchester County voters on the November 2, 2004 Dorchester ballot. The referendum passed and will allow the sale of bonds that will generate a maximum of \$125 million.

104 Civic Center, Summerville, SC 29483-6000 • 843.871.6000, Fx: 843.871.6954

www.summerville.sc.us

Subsequent to one-cent transportation sales tax referendum being passed in November 2004, Dorchester County established the Dorchester County Sales Tax Transportation Authority and began working on the projects. An Intergovernmental Agreement (IGA) has been developed and approved between the South Carolina Department of Transportation and the Authority for the design and construction of many of these projects. Additionally, the town of Summerville, with support from Dorchester County, has contracted with Day Wilburn Associations to conduct a traffic study in the greater Summerville area to identify additional road, bicycle, and pedestrian improvements that are needed and will be funded as a part of our capital improvement program.

To date many of the less complex one-cent sales tax projects have been completed. However, many of the larger projects may have to be delayed due to design modifications and construction escalation because the estimated cost to complete these remaining projects on our list has exceeded our original estimates.

As a result of this projected shortfall, Dorchester County is requesting financial assistance from the South Carolina Transportation Infrastructure Bank to complete our road improvement program in general, and the Dorchester Road, Berlin G. Myers Parkway, Bacons Bridge Road, US Highway 78, and Orangeburg Road projects, in particular. To that end, I have written you to express my strongest support and the town of Summerville's support for Dorchester County's application for assistance from the State Infrastructure Bank.

Thanks in advance for your time and consideration of this most important matter to the future vitality of the greater Summerville Dorchester County area.

With warmest regards, I am sincerely

Berlin S. Myers, Mayor

Town of Summerville, South Carolina



OFFICE OF THE MAYOR

R. KEITH SUMMEY MAYOR

th Charlesto.

November 13, 2006

Mr. Don Leonard, Chairman South Carolina Department of Transportation P.O. Box 191 Columbia, SC 29202

Re:

Letter of Support for Dorchester County Application for Financial Assistance from the South Carolina Transportation Infrastructure Bank

#### Dear Chairman Leonard:

As mayor of the City of North Charleston, I am concerned about traffic in lower Dorchester County and the Dorchester Road Corridor, in particular. The Dorchester Road Corridor is vitally important to the City of North Charleston and Dorchester County. Many new residential subdivisions are under construction and we have seen a rise in the construction of retail and commercial businesses as well.

Dorchester County and its municipalities, including the city of North Charleston, recognized the need to enhance our transportation system and in May of 2004 the Dorchester County Citizens Committee was formed and appointed by Dorchester County Council and the municipal councils of Dorchester County to assess highway construction and maintenance needs for all Dorchester County Roads except interstates 26 and 95. Through this process, the Citizens Committee identified 22 road projects that should be undertaken including Dorchester Road, Future Drive, and Lincoln Boulevard in the City of North Charleston.

This list of projects, along with a one-cent (1¢) proposed sales tax increase, was presented to the Dorchester County voters on the November 2, 2004 Dorchester ballot. The referendum passed and will allow the sale of bonds that will generate a maximum of \$125 million.

City of North Charleston

Subsequent to one-cent transportation sales tax referendum being passed in November 2004, Dorchester County established the Dorchester County Sales Tax Transportation Authority and began working on the projects. An Intergovernmental Agreement (IGA) has been developed and approved between the South Carolina Department of Transportation and the Authority for the design and construction of many of these projects.

While many of the smaller sales tax projects have been completed, due to design modifications and construction escalation, the estimated cost to complete the remaining projects on our list has exceeded our original estimates. Because of this projected shortfall, Dorchester County is requesting financial assistance from the South Carolina Transportation Infrastructure Bank to complete our road improvement program in general, and the Dorchester Road, Berlin G. Myers Parkway, Bacons Bridge Road, US Highway 78, and Orangeburg Road projects, in particular. Therefore, I have written this letter to express my support and the City of North Charleston's support for Dorchester County's application for assistance from the Infrastructure Bank.

Thanks in advance for your consideration.

Best regards,

R. Keith Summey, Mayor

City of North Charleston, South Carolina

November 13, 2006

Mr. Don Leonard, Chairman South Carolina Department of Transportation P.O. Box 191 Columbia, SC 29202

Re:

Letter of Support for Dorchester County Application for Financial Assistance from the South Carolina Transportation Infrastructure Bank

## Dear Chairman Leonard:

The greater Ridgeville area is experiencing unprecedented residential growth and as mayor of the town of Ridgeville, I am keenly aware of the need to manage this growth and to provide additional infrastructure to support this growth. Additionally, I understand the importance of maintaining our existing infrastructure and sustaining our high quality of life that has attracted new residents and helped us to retain existing residents.

Many of our residents have chosen Ridgeville because it is a rural small town that is not too far by highway and interstate to major employment opportunities in the Charleston and North Charleston areas. To that end, the town of Ridgeville, Dorchester County, and its other municipalities, large and small, recognized the need to enhance our regional transportation system to enhance this connectedness. Subsequently, in May of 2004 the Dorchester County Citizens Committee was formed and appointed by Dorchester County Council and the municipal councils of Dorchester County to assess highway construction and maintenance needs for all Dorchester County Roads except interstates 26 and 95. Through this process, the Citizens Committee identified 22 road projects that should be undertaken, including US Highway 78 which is a major arterial that connects Ridgeville to St. George, Summerville, Lincolnville, and North Charleston.

This list of projects, along with a one-cent  $(1\not e)$  proposed sales tax increase, was presented to the Dorchester County voters on the November 2, 2004 Dorchester ballot. The referendum passed and will allow the sale of bonds that will generate a maximum of \$125 million.

After the one-cent transportation sales tax referendum was passed in November 2004, Dorchester County established the Dorchester County Sales Tax Transportation Authority and began working on the projects. An Intergovernmental Agreement (IGA) was been developed and approved between the South Carolina Department of Transportation, the Transportation Authority, and Dorchester County for the design and construction of many of these projects.

Many of the smaller sales tax projects such as local road and sidewalk improvements in Ridgeville have been completed. However, due to design modifications and construction

escalation, the estimated cost to complete the remaining projects on our list has exceeded our original estimates. Because of this projected shortfall, Dorchester County is requesting financial assistance from the South Carolina Transportation Infrastructure Bank to complete our road improvement program in general, and the Dorchester Road, Berlin G. Myers Parkway, Bacons Bridge Road, US Highway 78, and Orangeburg Road projects, in particular. Therefore, I have written this letter to express the town of Ridgeville's continued support of the 22 one-cent transportation sales tax projects and current support for Dorchester County's application for assistance from the Infrastructure Bank

Thanks in advance for your time and thoughtful consideration.

Sinceraly

James Williams, Mayor

Town of Ridgeville, South Carolina

# Town of Harleyville 119 South Railroad Ave. P.O. Box 35 Harleyville, SC 29448

Phone: (843) 462-7676 Fax: (843) 462-2485

Charles Ackerman Mayor

Amanda Childers Clerk/Treasurer Council Members Elaine Westbury Jody Eargle Allen Haynes

November 13, 2006

Mr. Don Leonard, Chairman South Carolina Department of Transportation P.O. Box 191 Columbia, SC 29202

Re: Letter of Support for Dorchester County Application for Financial Assistance from the South Carolina Transportation Infrastructure Bank

#### Dear Chairman Leonard:

The Harleyville area has long been a center of employment in upper Dorchester and lower Orangeburg counties. Our area has been endowed with the essential natural resources necessary to produce cement as evidenced by the three major cement plants, Giant, LaFarge, and Holcim, in the Harleyville and Holly Hill areas. As our major employers, the cement plants, continue to make substantial new investment in plant upgrades and expansions, they have called upon the town of Harleyville and Dorchester County to upgrade and enhance our transportation corridors, SC 453 and US 178. To that end, it is vitally important to our economic future to maintain our existing infrastructure and sustain our quality of life, which attracted these corporate citizens and is helping us to attract new corporations and citizens that are locating new businesses that support this industrial sector.

To that end, Dorchester County and its municipalities, including Harleyville, recognized the need to enhance our regional transportation system and in May of 2004 the Dorchester County Citizens Committee was formed and appointed by Dorchester County Council and the municipal councils of Dorchester County to assess highway construction and maintenance needs for all Dorchester County Roads except interstates 26 and 95. Through this process, the Citizens Committee identified 22 road projects that should be undertaken, including US Highway 178, which is a major arterial that connects Harleyville to I-95 and Orangeburg County to the west and Summerville and Charleston to the east and SC 453, which connects Harleyville to I-26 and the Port of Charleston.

This list of projects, along with a one-cent (1¢) proposed sales tax increase, was presented to the Dorchester County voters on the November 2, 2004 Dorchester ballot. The referendum passed and will allow the sale of bonds that will generate a maximum of \$125 million.

After the one-cent transportation sales tax referendum was passed in November 2004, Dorchester County established the Dorchester County Sales Tax Transportation Authority and began working on the projects. An Intergovernmental Agreement (IGA) was been developed and approved between the South Carolina Department of Transportation, the Transportation Authority, and Dorchester County for the design and construction of many of these projects.

Many easy to construct sales tax projects such as local road and sidewalk improvements have been completed and others such as the resurfacing of US 178 are underway. However, due to design modifications and construction escalation, the estimated cost to complete the remaining projects on our list has exceeded our original estimates. Because of this projected shortfall, Dorchester County is requesting financial assistance from the South Carolina Transportation Infrastructure Bank to complete our road improvement program in general, and the Dorchester Road, Berlin G. Myers Parkway, Bacons Bridge Road, US Highway 78, and Orangeburg Road projects, in particular. Therefore, I have written this letter to express the town of Harleyville's support for Dorchester County's application for assistance from the State Infrastructure Bank.

Thanks in advance for your time and careful consideration.

Best regards,

Charles Ackerman, Mayor

Town of Harleyville, South Carolina

Charles W. Ackerman

# Town of St. George

David Sojourner, Sr. Mayor Post Office Box 904 St. George, South Carolina 29477 Jason C. Purvis Administrator

Oscar Odom, Jr. Mayor Pro-Tem

Phone (843) 563-3032 Fax: (843) 563-8238

Annette L. Moore Clerk & Treasurer

November 13, 2006

Mr. Don Leonard, Chairman South Carolina Department of Transportation P.O. Box 191 Columbia, SC 29202

Re:

Letter of Support for Dorchester County Application for Financial Assistance from the South Carolina Transportation Infrastructure Bank

#### Dear Chairman Leonard:

As the longtime Mayor of the Town of St. George, I have witnessed great changes in our local economy, tied to transportation, over the years. When I -95 came through Dorchester County and St. George, it brought new businesses to support the over 40,000 cars and people that pass through our town every day. As the seat of government for Dorchester County, St. George is starting to experience a period of renewal as over \$10 million is being invested in an 87 acre campus on US Highway 78 that will house the new 45,000 square foot Dorchester County Courthouse, a new fire and EMS station, and commercial and retail businesses.

Dorchester County and its municipalities, including St. George, recognized the need to enhance our transportation system and in May of 2004 the Dorchester County Citizens Committee was formed and appointed by Dorchester County Council and the municipal councils of Dorchester County to assess highway construction and maintenance needs for all Dorchester County Roads except interstates 26 and 95. Through this process, the Citizens Committee identified 22 road projects that should be undertaken, including improvements to US Highway 78 and US Highway 15, which are major arterials that connect St. George to I-95 and Orangeburg County to the west and to I-26 and Orangeburg County to the north and Colleton County and Walterboro to the south.

This list of projects, along with a one-cent (1¢) proposed sales tax increase, was presented to the Dorchester County voters on the November 2, 2004 Dorchester ballot. The referendum passed and will allow the sale of bonds that will generate a maximum of \$125 million.

Subsequent to one-cent transportation sales tax referendum being passed in November 2004, Dorchester County established the Dorchester County Sales Tax Transportation Authority and began working on the projects. An Intergovernmental Agreement (IGA) has been developed and approved between the South Carolina Department of Transportation and the Authority for the design and construction of many of these projects.

To date many of the less complex one-cent sales tax projects have been completed. However, many of the larger projects my have to be delayed due to design modifications and construction

escalation because the estimated cost to complete these remaining projects on our list has exceeded our original estimates.

As a result of this projected shortfall, Dorchester County is requesting financial assistance from the South Carolina Transportation Infrastructure Bank to complete our road improvement program in general, and the US Highway 78, Bacons Bridge Road, Berlin G. Myers Parkway, Dorchester Road, and Orangeburg Road projects, in particular. Therefore, I have written you to express my support and the town of St. George's support for Dorchester County's application for assistance from the State Infrastructure Bank.

Thanks in advance for your time and consideration of the Dorchester County application.

With warmest regards, I am sincerely

David C. Sojourner, Mayor

Wals Syram

Town of St. George, South Carolina



# Town of Recuesuille

P.O. Box 1 Reevesville, South Carolina 29471

November 13, 2006

Mr. Don Leonard, Chairman South Carolina Department of Transportation P.O. Box 191 Columbia, SC 29202

Re: Letter of Support for Dorchester County Application for Financial Assistance

from the South Carolina Transportation Infrastructure Bank

#### Dear Chairman Leonard:

As the longtime mayor of the town of Reevesville, I have witnessed great changes in our local economy, tied to transportation, over the years. When I -95 came through Dorchester County, it brought new businesses to support the over 40,000 cars and people that pass through this part of the County every day.

Dorchester County and its municipalities, recognized the need to enhance our transportation system and in May of 2004 the Dorchester County Citizens Committee was formed and appointed by Dorchester County Council and the municipal councils of Dorchester County to assess highway construction and maintenance needs for all Dorchester County Roads except interstates 26 and 95. Through this process, the Citizens Committee identified 22 road projects that should be undertaken, including improvements to US Highway 78 and US Highway 15, which are major arterials that connect Reevesville to I-95 and Orangeburg County to the west and to I-26 and Orangeburg County to the north and Colleton County and Walterboro to the south.

This list of projects, along with a one-cent (1¢) proposed sales tax increase, was presented to the Dorchester County voters on the November 2, 2004 Dorchester ballot. The referendum passed and will allow the sale of bonds that will generate a maximum of \$125 million.

Subsequent to one-cent transportation sales tax referendum being passed in November 2004, Dorchester County established the Dorchester County Sales Tax Transportation Authority and began working on the projects. An Intergovernmental Agreement (IGA) has been developed and approved between the South Carolina Department of Transportation and the Authority for the design and construction of many of these projects.

To date many of the less complex one-cent sales tax projects have been completed. However, many of the larger projects may have to be delayed due to design modifications and construction escalation because the estimated cost to complete these remaining projects on our list has exceeded our original estimates.

As a result of this projected shortfall, Dorchester County is requesting financial assistance from the South Carolina Transportation Infrastructure Bank to complete our road improvement program in general, and the US Highway 78, Bacons Bridge Road, Berlin G. Myers Parkway, Dorchester Road, and Orangeburg Road projects, in particular. Therefore, I have written you to express my support and the town of Reevesville's support for Dorchester County's application for assistance from the State Infrastructure Bank.

Thanks in advance for your time and consideration of the Dorchester County application.

With warmest regards, I am sincerely

Paul Wimberly, Mayor

Town of Reevesville, South Carolina

402 North Main Street/PO Box 670 • Summerville, SC 29484

\*Phone 843-873-2931 Fax: 843-875-4464

www.greatersummerville.org



November 13, 2006

Mr. Don Leonard, Chairman South Carolina Department of Transportation P.O. Box 191 Columbia, SC 29202

Re:

Letter of Support for Dorchester County Application for Financial Assistance from the South Carolina Transportation Infrastructure Bank

Dear Chairman Leonard:

As the President and CEO of the Greater Summerville/Dorchester County Chamber of Commerce, I am concerned about helping our businesses grow, improving our citizens' quality of life, and promoting our community as a place to visit, live, work, and play. The greater Summerville area is booming and it is a wonderful place, but we must address traffic concerns in order to sustain the residential, retail, and commercial development that has come to our area.

As the business, medical, and retail center for Dorchester County and portions of Berkeley and western Charleston County, it seems that all roads lead to Summerville. Summerville's major transportation corridors, including US Highway 78 (N. 5<sup>th</sup> Street), US 17A (Main Street/Boone Hill Road), SC Highway 165 (Berlin G. Myers Parkway/Bacons Bridge Road), and SC Highway 58 (Orangeburg Road) and SC Highway 642 (Dorchester Road), are inundated with traffic.

The business community in the greater Summerville area recognized the need to enhance our transportation system. Subsequently, in May of 2004, the Dorchester County Citizens Committee was formed and appointed by Dorchester County Council and the municipal councils of Dorchester County to assess highway construction and maintenance needs for all Dorchester County Roads except interstates 26 and 95. This Chamber of Commerce took an active role. Through this process, the Citizens Committee identified 22 road projects that should be undertaken.

This list of projects was included in referendum, along with a proposed one-cent (1¢) sales tax increase, that was placed on the November 2, 2004 ballot for consideration by Dorchester County voters. This Chamber of Commerce took the lead in promoting the passage of the referendum and the referendum passed, allowing the sale of bonds that will generate a maximum of \$125 million.

Subsequent to the passage of the one-cent transportation sales tax referendum in November 2004, Dorchester County established the Dorchester County Sales Tax Transportation Authority and began working on the projects. A shortfall in funding was identified through this process. As a result of this projected shortfall, Dorchester County is requesting financial assistance from the South Carolina Transportation Infrastructure Bank to complete our road improvement program in general, and the Dorchester Road, Berlin G. Myers Parkway, Bacons Bridge Road, US Highway 78, and Orangeburg Road projects, in particular. To that end, I have written you to express the chamber's support for Dorchester County's application for assistance from the State Infrastructure Bank.

Thank you for your consideration of this matter of importance to the business community of the greater Summerville area.

Sincerely,

Quince E. Cody President/CEO Mr. Don Leonard, Chairman South Carolina Department of Transportation November 15, 2006

Page Two

Dorchester County has become the fastest growing county in South Carolina and the 33<sup>rd</sup> fastest growing in the United States. Typically this growth and its projected growth over the next several years will generate major highway congestion if not addressed correctly.

Approval of Dorchester County's request to the State Infrastructure Bank will greatly aid in solving the problems outlined above.

Thank you

Jim Friar, CEcD, Director Economic Development

JF:whs



Total Rankings (001-0)	73	69	69	68	89	99	65	65	64	63	63	9	09	59	58	58	58	22	27	57	26	55	25	ing	53	20	24	1
Description	Trolley Road to US 17A - widen to multilanes w/ median	Trolley Rd. to Ashley Phosphate Rd widen from 4 to 6 lanes	Add turn lanes and other improvements to 2-lane road	From existing 4-lane to Ashley River Road - widen to multilanes w/ median	Savannah Highway to Ashley River Road – widen to multilanes w/ median	Crowfield Blvd. to US 17A – widen from 2 to 4 lanes	Bees Ferry Road to Dorchester Road - new location multilanes w/ median	Otranto Road to Dorchester Rd - new location 4-lanes w/ interchange at I-26	Maple Street to Berlin Myers Parkway - new location 2-lanes	Bacons Bridge Road to US 17A - new location multilanes w/ median	IOP Connector to SC 41 – widen from 4 to 6 lanes	US 17 to Berkeley County Line – widen 10 multilanes w/ median	Red Bank Road to Goose Creek Blvd – partial new location multilanes w/ median	Bohicket Road to East of Stono River - widen to multilanes w/ median	Liberty Hall Road to Goose Creek Boule ard - two lanes on new location	US 52 to US 176 – widen from 2 to 4 lanes	US 52 to N Rhett Ave. – new alignment	Isle of Palms Connector to Six Mile Road - new location multilanes w/ median	Mabeline Road to Eagle Landing Boulevard - two lanes on new location	US 52 to Lacross Road - widen to multilanes w/ median	Jedburg Rd to 0.75 miles south of Berlin Myers - widen to multilanes w/ median	West Ashley to Folly Road – new location 4-lane freeway	I-526 to SC 41 - widen from 2 to 4 lanes (divided)	Committed Project or Recommended for Consideration for Innovative Financing	Dorchester Road to Mallard Road – widen from 2 to 4 lanes	Mathis Ferry Rd. to Rifle Range Rd widen 2-4 lanes, improve intersections	Realign I-26 from US 17 to Meeting Street Rd.	I-26 to new port terminal - new limited access alignment
Facility	20 Dorchester Road	42 Dorchester Road	31 Harborview Road	21 Bacons Bridge Road	1 Bees Ferry Road	40 College Park Road	12 SC 61 Expressway	24 Future Dr./Palmetto Commerce Pkwy. Ctr.	23 Maple Street Extension/Berlin Myers north ext.	11 Berlin Myers (Phase III)	32 US 17	6 SC 41	4 North Rhett Extension (Alternative 2)	5 Maybank Highway	3 North Rhett Extension (Alternative 1)	41 Liberty Hall Road	46 Ashley Phosphate extension	27 Hungryneck Connector	47 Railroad Avenue extension	8 Mall Drive	14 US 78	15 Mark Clark Expressway	25 Clements Ferry Road	Com	48 Old Orangeburg Road	39 Bowman Road	44 I-26 Realignment	33 I-26 Port access road
	A	O Dorchester Road	O Dorchester Road	12 Dorchester Road 12 Dorchester Road 13 Harborview Road	10 Dorchester Road Dorchester Road Harborview Road Harborview Bridge Road	Dorchester Road  Dorchester Road  Harborview Road  Harborview Road  Bacons Bridge Road  Bees Ferry Road	Dorchester Road Dorchester Road Harborview Road Bacons Bridge Road Bees Ferry Road College Park Road	1 Bees Ferry Road 1 Bees Ferry Road 2 Bacons Bridge Road 2 Bacons Bridge Road 2 Bacons College Park Road 2 College Park Road 2 SC 61 Expressway	D Dorchester Road  20 Dorchester Road  42 Dorchester Road  31 Harborview Road  21 Bacons Bridge Road  1 Bees Ferry Road  40 College Park Road  12 SC 61 Expressway  24 Future Dr./Palmetto	Dorchester Road  20 Dorchester Road  42 Dorchester Road  31 Harborview Road  21 Bacons Bridge Road  1 Bees Ferry Road  40 College Park Road  12 SC 61 Expressway  24 Future Dr./Palmetto  23 Maple Street Extensi	Dorchester Road  20 Dorchester Road  42 Dorchester Road  31 Harborview Road  21 Bacons Bridge Road  1 Bees Ferry Road  40 College Park Road  40 College Park Road  24 Future Dr./Palmetto  25 Maple Street Extensi  11 Berlin Myers (Phase)	Dorchester Road  20 Dorchester Road  42 Dorchester Road  31 Harborview Road  21 Bacons Bridge Road  1 Bees Ferry Road  40 College Park Road  40 College Park Road  22 Future Dr./Palmetto  23 Maple Street Extensi  11 Berlin Myers (Phase  32 US 17	Dorchester Road  20 Dorchester Road  42 Dorchester Road  21 Bacons Bridge Road  1 Bees Ferry Road  40 College Park Road  40 College Park Road  12 SC 61 Expressway  24 Future Dr./Palmetto  23 Maple Street Extensi  11 Berlin Myers (Phase)  32 US 17	Dorchester Road  20 Dorchester Road  42 Dorchester Road  31 Harborview Road  21 Bacons Bridge Road  1 Bees Ferry Road  40 College Park Road  12 SC 61 Expressway  24 Future Dr./Palmetto  23 Maple Street Extensi  11 Berlin Myers (Phase)  32 US 17  6 SC 41	Dorchester Road  20 Dorchester Road  42 Dorchester Road  31 Harborview Road  21 Bacons Bridge Road  1 Bees Ferry Road  40 College Park Road  12 SC 61 Expressway  24 Future Dr./Palmetto  23 Maple Street Extensi  11 Berlin Myers (Phase)  32 US 17  6 SC 41  4 North Rhett Extensic	Dorchester Road  20 Dorchester Road  42 Dorchester Road  31 Harborview Road  21 Bacons Bridge Road  12 Bees Ferry Road  40 College Park Road  12 SC 61 Expressway  24 Future Dr./Palmetto  23 Maple Street Extensi  11 Berlin Myers (Phase)  32 US 17  6 SC 41  4 North Rhett Extensic  5 Maybank Highway  3 North Rhett Extensic	Dorchester Road  20 Dorchester Road  42 Dorchester Road  21 Bacons Bridge Road  1 Bees Ferry Road  40 College Park Road  12 SC 61 Expressway  24 Future Dr./Palmetto 23 Maple Street Extensi  11 Berlin Myers (Phase)  32 US 17  6 SC 41  4 North Rhett Extensic  5 Maybank Highway  3 North Rhett Extensic  5 Maybank Highway  11 Liberty Hall Road	Dorchester Road  20 Dorchester Road  21 Bacons Bridge Road  21 Bacons Bridge Road  21 Bacons Bridge Road  40 College Park Road  40 College Park Road  22 Future Dr./Palmetto  23 Maple Street Extensi  11 Berlin Myers (Phase)  32 US 17  6 SC 41  4 North Rhett Extensic  5 Maybank Highway  3 North Rhett Extensic  41 Liberty Hall Road  46 Ashley Phosphate ext	Dorchester Road  20 Dorchester Road  21 Harborview Road  21 Bacons Bridge Road  1 Bees Ferry Road  40 College Park Road  12 SC 61 Expressway  24 Future Dr./Palmetto  23 Maple Street Extensi  11 Berlin Myers (Phase)  32 US 17  6 SC 41  4 North Rhett Extensic  5 Maybank Highway  3 North Rhett Extensic  4 North Rhett Extensic  5 Maybank Highway  3 North Rhett Extensic  4 North Rhett Extensic  5 Maybank Highway  6 SC 41  6 SC 41  7 Hungryneck Connect	20 Dorchester Road 42 Dorchester Road 31 Harborview Road 31 Harborview Road 31 Bees Ferry Road 40 College Park Road 12 SC 61 Expressway 24 Future Dr./Palmetto 23 Maple Street Extensi 11 Berlin Myers (Phase) 32 US 17 6 SC 41 4 North Rhett Extensic 5 Maybank Highway 3 North Rhett Extensic 5 Maybank Highway 3 North Rhett Extensic 5 Maybank Highway 6 SC 41 4 Liberty Hall Road 46 Ashley Phosphate extensic 27 Hungryneck Connect 47 Railroad Avenue exte	Dorchester Road  20 Dorchester Road  42 Dorchester Road  31 Harborview Road  21 Bacons Bridge Road  12 Bacons Bridge Road  40 College Park Road  12 SC 61 Expressway  24 Future Dr./Palmetto  23 Maple Street Extensi  11 Berlin Myers (Phase SC 41)  6 SC 41  4 North Rhett Extensic  5 Maybank Highway  3 North Rhett Extensic  41 Liberty Hall Road  46 Ashley Phosphate ext  27 Hungryneck Connect  47 Railroad Avenue exte	Dorchester Road  20 Dorchester Road  21 Bacons Bridge Road  21 Bacons Bridge Road  21 Bacons Bridge Road  22 Bacons Bridge Road  23 Harborview Road  40 College Park Road  24 Future Dr./Palmetto 25 Maple Street Extensi  26 SC 41  4 North Rhett Extensic  5 Maybank Highway 26 SC 41  4 North Rhett Extensic 27 Hungryneck Connect 27 Hungryneck Connect 27 Hungryneck Connect 27 Railroad Avenue exte 8 Mall Drive	Dorchester Road  20 Dorchester Road  42 Dorchester Road  21 Bacons Bridge Road  1 Bees Ferry Road  40 College Park Road  40 College Park Road  12 SC 61 Expressway  24 Future Dr./Palmetto  23 Maple Street Extensi  11 Berlin Myers (Phase)  32 US 17  6 SC 41  4 North Rhett Extensic  5 Maybank Highway  3 North Rhett Extensic  4 North Rhett Extensic  5 Maybank Highway  6 SC 41  4 Iberty Hall Road  46 Ashley Phosphate ext  27 Hungryneck Connect  47 Railroad Avenue exte  8 Mall Drive  14 US 78  15 Mark Clark Expressw	20 Dorchester Road 42 Dorchester Road 42 Dorchester Road 31 Harborview Road 31 Harborview Road 40 College Park Road 40 College Park Road 11 SC 61 Expressway 24 Future Dr./Palmetto 23 Maple Street Extensic 11 Berlin Myers (Phase) 32 US 17 6 SC 41 4 North Rhett Extensic 5 Maybank Highway 3 North Rhett Extensic 5 Maybank Highway 41 Liberty Hall Road 46 Ashley Phosphate ext 6 Ashley Phosphate ext 7 Railroad Avenue exte 8 Mall Drive 14 US 78 15 Mark Clark Expressw 25 Clements Ferry Road 25 Clements Ferry Road	20 Dorchester Road 42 Dorchester Road 42 Dorchester Road 31 Harborview Road 31 Harborview Road 40 College Park Road 11 SC 61 Expressway 24 Future Dr./Palmetto 23 Maple Street Extensic 11 Berlin Myers (Phase) 32 US 17 6 SC 41 4 North Rhett Extensic 5 Maybank Highway 3 North Rhett Extensic 5 Maybank Highway 6 SC 41 4 Liberty Hall Road 46 Ashley Phosphate ext 27 Hungryneck Connect 47 Railroad Avenue exte 8 Mall Drive 14 US 78 15 Mark Clark Expressw	Dorchester Road  20 Dorchester Road  21 Bacons Bridge Road  21 Bacons Bridge Road  21 Bacons Bridge Road  22 Bacons Bridge Road  23 Harborview Road  40 College Park Road  24 Future Dr./Palmetto 25 Maple Street Extensi  26 SC 41  4 North Rhett Extensic  5 Maybank Highway 27 Hungryneck Connect 41 Liberty Hall Road 46 Ashley Phosphate exte 27 Hungryneck Connect 47 Railroad Avenue exte 8 Mall Drive  14 US 78  15 Mark Clark Expressw  25 Clements Ferry Road  26 Old Orangeburg Roa	20 Dorchester Road 42 Dorchester Road 42 Dorchester Road 31 Harborview Road 32 Bacons Bridge Road 40 College Park Road 40 College Park Road 12 SC 61 Expressway 24 Future Dr./Palmetto 23 Maple Street Extensic 11 Berlin Myers (Phase) 32 US 17 6 SC 41 4 North Rhett Extensic 5 Maybank Highway 3 North Rhett Extensic 41 Liberty Hall Road 46 Ashley Phosphate ext 27 Hungryneck Connect 47 Railroad Avenue exte 8 Mall Drive 14 US 78 15 Mark Clark Expressw 25 Clements Ferry Road 26 Clements Ferry Road 39 Bowman Road	20 Dorchester Road 42 Dorchester Road 42 Dorchester Road 31 Harborview Road 31 Harborview Road 40 College Park Road 12 SC 61 Expressway 24 Future Dr./Palmetto 23 Maple Street Extensic 11 Berlin Myers (Phase) 32 US 17 6 SC 41 4 North Rhett Extensic 5 Maybank Highway 3 North Rhett Extensic 5 Maybank Highway 41 Liberty Hall Road 46 Ashley Phosphate ext 27 Hungryneck Connect 47 Railroad Avenue exte 8 Mall Drive 14 US 78 15 Mark Clark Expressw 25 Clements Ferry Road 48 Old Orangeburg Road 49 I-26 Realignment



**CHATS FINANCIAL STATEMENT** 

PIN# PRI	IORITY	GUIDESHARE PROJECTS	FY 2009	FY 2010	FY 2011	FY 2012	FY 2013	FY 2014	FY 2015	TIP COST (2010-2015)	REMAINING CHATS COST (2016+)	FUNDING
23349	13	BERLIN MYERS PARKWAY - LAST PHASE	800 PE		1,500 PE					\$28,362		CHATS Guideshare and
		(SC 165 TO US 17A) ✓		7,200 C 14,662 **	2,500 C	2,500 C						Dorchester Co. Sales Tax
		HARBORVIEW RD		14,002	2,000 0	2,000 0				\$6,000	To Be	CHATS Guideshare
	st-Share rojects		1 226 D	0 C 351 P	2,000 C	3,000 C	1,000 C			\$10.510	Determined	Charleston Co. Sales Tax
-	Tojecis	(SC 30 TO FORT JOHNSON RD)	1,336 P 154 R	1,200 R 0 C	1,349 R 2,200 C	3,210 C	2,200 C			\$10,510		Chaneston Co. Sales Tax
		BACON'S BRIDGE RD								\$7,500	To Be	CHATS Guideshare and
	st-Share rojects	(CURRENT 4 LANE TO JUST PAST HWY 61)					2,500 C	2,500 C	\$2,500 C		Determined	Dorchester Co. Sales Tax
		BEES FERRY RD					·	·		\$15,000	To Be	CHATS Guideshare
	st-Share rojects	(US 17 TO ASHLEY RIVER RD)		0 C	2000 C	3,000 C	4,000	3,000 C	3,000 C	\$7,000	Determined	SCDOT Federal Match Program
	10,000				7,000 C					ψ1,000		Seper readian material regiani
		LOCAL FUNDING	2,077 P	5,784 R	1000 C	10,000 C	1 120 C			\$17,923		Charleston Co. Sales Tax
Cos	st-Share	COLLEGE PARK ROAD			1000 C	10,000 C	1,139 C			\$2,300	To Be	CHATS Guideshare- \$2,300
	Project	(FROM US HWY 17 ALT TO CORPORATE PKWY)						1,000 C	1,300 C		Determined	
		LOCAL FUNDING		235 PL	2000 R	0.405 . 0				\$19,000		Berkeley County Sales Tax- \$17000
1058		CONGESTION MANAGEMENT	25 PL	3,000 R 25 PL	4,600 C 25 PL	9,165 C 25 PL	25 PL	25 PL	25 PL	\$1,150		STP
		SIGNAL SYSTEM IMPROVEMENT			1,000 C			-		, , , ,		
		LONG RANGE PLAN	24 PL	25 PL	25 PL	25 PL	25 PL	25 PL	25 PL			STP
0031		INTERSECTION IMPROVEMENTS  MURRAY DR. @ HANAHAN RD. (CITY OF HANAHAN)	300 C	220 R 2,088 C						\$2,308		NHS/STP/CMAQ Berkeley Co. Transpo. Sales Tax-
		LOCAL FUNDING		800 C						\$800		\$800,000
		INTERSECTION IMPROVEMENTS								\$1,100		NHS/STP/CMAQ
		EMBASSY AT OLD ORANGEBURG COMMUTER RAIL STUDY	97 PL	776 C	324 C 1,400 PL					\$1,400		STP
		US HWY 52 / US HWY 78 BICYCLE FACILITY	C	698 C	1,100 1 2					\$698		STP
		I-26 ANALYSIS		1,000	1,026 PL 1,000	1,000	1,000	1,000	1,000	\$1,026		STP
		COMPLETE STREETS  REGIONAL LAND USE PLAN		1,000 PL	1,000	1,000	1,000	1,000	1,000	\$6,000 \$1,000		STP STP Federal Funding 80% State Funding 20%
		NECK AREA MASTER PLAN		1,000 PL						\$1,000		,
		TRANSPORTATION MODELING/SIMULATION SYSTEM IMPROVEMENTS		1,000 1 2	50 PL				47 PL			
		DEBT SERVICE	6,594	6,394	6,343	6,297	6,311	6,285	6,258	\$37,888		
		GUIDESHARE SUBTOTALS	7,840	\$35,088	\$19,193	\$15,847	\$14,861	\$13,835	\$14,155	\$112,979	\$112,979	
		GUIDESHARE ALLOCATION	42.002	42.002	40.400	40.400	40.400	40 400	40 400	<b>\$04.050</b>		1
		NON ARRA FUNDS	13,993	13,993 14,662	16,193	16,193	16,193	16,193	16,193	\$94,958 \$14,662		
		CARRYOVER AVAILABLE	3,280	9,433	3,000		346	1,678	4,036	\$18,493		
		BOND PROCEEDS										
		GUIDESHARE SUBTOTALS BALANCE	7,840 9,433	35,088 3,000	19,193 0	15,847 346	14,861 1,678	13,835 4,036	14,155 6,074	\$112,979 15,134		
		BALANGE	3,400	0,000	Ü	040	1,070	4,000	0,014	10,104		<u> </u>
PROJECT	TS EXEMPT	FROM GUIDESHARE										
BDIDGE I	DEDI ACEME	NT & REHAB PROJECTS										FEDERAL AID BRIDGE PROGR
SC 171 SC 703 SC 171 S-20 SC 174 US 78 SC 174 S-379 S-86 SC 174 SC 77 S-32 S-91 S-20 S-967	1 3 1 4			1,790 PE 4,892 R	152 R							

\*Cost-Share Projects-Funding is to be shared by county sales tax revenues and CHATS Guideshare funding (either NTS or STP). Funding will be approximately \$2.5 million a year for Dorchester Co. projects and \$3 million a year for Charleston Co. projects that are active during the current MTIP years.

\*\*Non ARRA Funds

	PROJECTS EXEMPT FROM GUIDESHARE			LIOTED	LINDED ADDA F		ION.	1	T	
	PAVEMENT PROJECTS	-		LISTED	UNDER ARRA F	PROJECTS SECTI	ION			
	INTERSECTION SAFETY PROJECTS S-37 @ S-33									
	SC41 @ S-50									
	S-535 @ S-1258									
	S-28 @ S-53									
	S-53 @ S-67							\$8,950	)	FEDERAL AID SAFETY PROJECTS
	S-28 @ S-95 S-51 @ S-504									
	SC 61 @ S-504									
	S-13 @ S-58									
			250 PL	500 R						
			4.700 C	3.500 C						
	PAVEMENT SIGNING & MARKING		,	W	AITING FOR SC	DOT UPDATES	<u>.</u>			
	ITS (INTERSTATE)			W	AITING FOR SC	DOT UPDATES				
	INCIDENT RESPONSE PROGRAM			W	AITING FOR SC	DOT UPDATES				
	APPROPRIATION EARMARKS			SEE S	STIP APPROPRIA	ATION EARMARK	S			
22336	I-26 / REMOUNT ROAD INTERCHANGE - EXIT 212 & I-26 / AVIATION AVE INTERCHANGE - EXIT 211							\$43,000		NHS/IM
	(I-26 WIDENING FROM I-526 TO A POINT NEAR MIDLAND PARK RD / S-1187)	26,600 C	38,000 C	5,000 C						
	I-526 (WIDENING FROM I-26 TO SC 7)		2,500 PE		2,500 PE			\$5,000		NHS / IM
	I-526 (INTERSTATE REHAB - MM 17 TO NEAR MM 20)		150 P					\$7,350		FEDERAL AID - IM
			7,200 C							
BR-12	SC 41 BRIDGE REPLACEMENT (OVER WANDO RIVER)			10,000 C	22,500 C	22,500 C		\$55,000		FEDERAL AID - BRIDGE PROGRAM
	WAMBAW CYCLE TRAIL HARDENING		100 C					\$100		FEDERAL LANDS - REC. TRAILS
	WANNAMAKER NATURE TRAILS		75 C					\$75		FEDERAL LANDS - REC. TRAILS
	WEST ASHLEY GREENWAY - 3 PIPES BRIDGE REPLACEMENT		121 C					\$121		FEDERAL LANDS - REC. TRAILS
SU 10(1),	FORT MOULTRIE VISTOR CENTER							\$564	ļ.	PARK ROADS & PARKWAYS
900(1)	RESURFACE ENTRANCE ROAD & PARKING AREA		564 C							
	STEED CREEK RD (S-1032/S-133)							\$3,000		PUBLIC LANDS HIGHWAY-
FH 204(1)	(US 17 to BERKELEY CO. LINE)									FOREST HIGHWAY
	RESURFACING & SAFETY IMPROVEMENTS	244 C	3,000 C							ARRA FUNDS - \$244,000
	PROJECTS EXEMPT FROM GUIDESHARE SUBTO	OTAL \$73,898	\$99,875	\$84,677	\$55,910	\$37,930		\$278,392		274

	STATE INFRASTRUCTURE BANK PROJECTS						
27488	BRIDGE AT COOPER RIVER (DEMOLITION PROJECT)	20,000					OTHER
	SIB SUBTOTAL	\$20,000					

PIN#	AMERICAN RECOVERY AND REINVESTMENT ACT OF 2009 PROJECTS	FY 2009	FY 2010	FY 2011	FY 2012	FY 2013	FY 2014	FY 2015	TIP COST (2010-2015)	REMAINING CHATS COST (2016+)	FUNDING
	BRIDGE REPLACEMENT & REHAB PROJECTS BRICKYARD ROAD (S-1958)	1,100 C									ARRA FUNDS - \$990,000 FEDERAL AID BRIDGE- \$110,000
	PAVEMENT RESURFACING PROJECTS S-6 (FROM S-243 TO US 52) S-791 (FROM S-1142 TO US 52) S-1958 (FROM S-361 TO S-35) US 52 (FROM S-536 TO S-276) S-35 (FROM S-107 TO S-113) S-20 (FROM S-64 TO S-2143) S-894 (FROM SC 7 TO N. CHAS CITY LIMIT) S-233 (FROM SC 27 TO DEAD END) S-58 (FROM S-22 TO S-13) US 17 ALT (FROM SUMMERVILLE TOWN LIMIT TO S-211) US 176 (0.07 mi N of S-993 to 0.88 mi S of S-993) S-29 (S-503 TO A POINT NEAR S-136) S-20 (S-2134 to SC 700) S-1025 (US Naval Gate to 0.05 mi S of S-1217) US 52 (SC 642 to Railroad Crossing) US 52 (SC 642 to Near S-291) SC 642 (S-62 to Chas. Co. Line)	10,026 C									ARRA FEDERAL AID PAVEMENT MAN.
	INTERSTATE ITS I-526 FIBER OPTIC CABLE	900* C									ARRA
	PAVEMENT SIGNING & MARKING I-526 MARKING PROJECT	385 C									ARRA
	INTERSTATE MAINTENANCE I-26 EAST BOUND MM 209- MM 217 I-26 WEST BOUND MM 209 - MM 219	12,000 C									ARRA
	INTERSTATE 26 REHABILITATION I-26 MILE MARKER 212-219	14,662 C	15,829 C						\$15,829		CHATS TMA ARRA ALLOCATION \$14.662 M & IM- \$1.167 M
	ARRA TRANSIT PROJECTS										
	CARTA CAPITAL PROGRAM BUS SHELTERS (SYSTEM-WIDE) FACILITY REHAB / RENOVATION VEHICLE REPLACEMENT	6,479 725 1,000 4,754									AMERICAN RECOVERY & REINVESTMENT ACT OF 2009
			4.5.55	1	1	1	1	1		1	-
L	2009 ECONOMIC STIMULUS BILL PROJECTS SUBTOTAL  IMINARY ENGINEERING. R - RIGHT OF WAY. C - CONSTRUCTION. PI - PI ANNING	\$45,552	\$15,829						\$15,829		

KEY: P - PRELIMINARY ENGINEERING, R - RIGHT OF WAY, C - CONSTRUCTION, PL - PLANNING

<sup>▼ -</sup> SAFETEA-LU EARMARK FUNDS HAVE BEEN IDENTIFIED TO FUND THE BERLIN MYERS PARKWAY PROJECT FOR ROW, BEGINNING IN FY 2007. ONCE THOSE FUNDS ARE EXPENDED. CHATS GUIDESHARES (A MAXIMUM OF \$4,489 MILLION)
WILL BE USED TO SUPPLEMENT THE EARMARKS FOR ROW AND ANY REMAINING GUIDESHARE FUNDS WILL GO TOWARDS CONSTRUCTION

JOHNNIE DODDS BOULEVARD	2,707 P	638 P						CHARLESTON COUNTY
(CAPACITY IMPROVEMENTS FROM ARTHUR RAVENEL, JR. BRIDGE		5,000 R	2,000 R				\$66,388	TRANSPORTATION SALES TAX
TO I-526 INTERCHANGE)		18,500 C	25,375 C	14,875 C				
MUSC ROAD IMPROVEMENTS	282 P							CHARLESTON COUNTY
(INFRASTRUCTURE IMPROVEMENTS TO ROADWAYS	400 R						\$5,500	TRANSPORTATION SALES TAX
SURROUNDING THE MUSC CAMPUS)		5,500 C						
JEDBURG RD. INTERCHANGE, I-26 WIDENING, I-26 FRONTAGE ROADS,	3,000 P	6,000 P						BERKELEY COUNTY
SHEEP ISLAND PKWY, & SHEEP ISLAND RD. INTERCHANGE AT I-26	29,600 R	1,400 R					\$95,700	TRANSPORTATION IMPACT FEE
		20,000 C	68,300 C					
SC 642 (DORCHESTER RD)							\$8,080	SCDOT Federal Match Program - 5
	II		8080 C					
(US 17A TO TROLLEY RD)								Dorchester Co. Sales Tax
U.S. 17 SEPTIMA CLARK PARKWAY								CITY OF CHARLESTON LOCALLY
(FROM END OF I-26 TO ASHLEY RIVER BRIDGES)	ll l		10,000 C				\$10,000	FUNDED PROJECT W/ FEDERAL
	ll l							FUNDING VIA THE USDOT TIGER
							\$146,300	PROGRAM - CITY PROVIDING \$2
			146,300 C				ψ1.10,000	MATCHING FUNDS
HENRY BROWN BLVD. EXTENSION							\$5,600	FEDERAL EARMARK
(FROM LIBERTY HALL RD TO US 52)	ll l		5,600					
SYSTEM CAPACITY IMPROVEMENT		190 PL	160 P				\$23,000	BERKELEY COUNTY LOCALLY
	ll l		1,000 R					FUNDED TRANSPO. SALES TAX
			11,200 C	10,450 C				
CLEMENTS FERRY ROAD - PHASE I		125 PL	160 P					BERKELEY COUNTY
(FROM I-526 to JACK PRIMUS RD)	ll l		250 R	465 R			\$8,000	LOCALLY FUNDED TRANSPORTA
CONTEXT- SENSITIVE CAPACITY IMPROVEMENT			С	2,400 C	4,600 C			SALES TAX PROJECT
CLEMENTS FERRY ROAD - PHASE II		125 PL	125 P					BERKELEY COUNTY
(FROM JACK PRIMUS RD TO SC 41)					750 R		\$12,000	LOCALLY FUNDED TRANSPORTA
CONTEXT- SENSITIVE CAPACITY IMPROVEMENT					3,800 C	7,200 C		SALES TAX PROJECT
MAYBANK HIGHWAY		589 P	711 P				\$15,000	Charleston Co. Sales Tax
(BOHICKET RD TO STONO RIVER)		0 R	6,900 R					
			0 C	3,400 C	3,400 C			

\* - Funding amount includes improvements in multiple areas of the state

(COST	IN	THOL	JSANDS
-------	----	------	--------

PIN#	FEDERAL TRANSIT ADMINISTRATION	FY 2009	FY 2010	FY 2011	FY 2012	FY 2013	FY 2014	FY 2015	TIP COST (2010-2015)	REMAINING CHATS COST (2016+)	FUNDING
	CARTA (RECIPIENT FOR REGION)								\$32,440		FTA SECTION 5307
	CAPITAL AND PREVENTIVE MAINTENANCE	4,879	4,769	5,008	5,258	5,521	5,797	6,087			FTA SECTION 5340
	CARTA (RECIPIENT FOR REGION)								\$6,020		FTA SECTION 5309
	INTERMODAL CENTER	475		6,020							STATE OF GOOD REPAIR PROGRAM
	CARTA										FTA SECTION 5309
	CAPITAL -STATEWIDE VEHICLE ACQUISITION FUND			403							STATEWIDE TRANSIT FACILITY PROG
	BERK-CHARL-DORCH COUNCIL OF GOVERNMENTS										FTA SECTION 5339
	ALTERNATIVES ANALYSIS										
	BERK-CHARL-DORCH COUNCIL OF GOVERNMENTS								\$576		FTA SECTION 5316
	JOB ACCESS & REVERSE COMMUTE	318	294	282							
	BERK-CHARL-DORCH COUNCIL OF GOVERNMENTS								\$320		FTA SECTION 5317
	NEW FREEDOM PROGRAM	185	162	159							
	·			·							·
	FTA SUBTOTAL	\$5,857	\$5,225	\$11,871	\$5,258	\$5,521	\$5,797	\$6,087	\$39,356		

SAFETEA-LU EARMARK PROJECTS									
RAILROAD AVENUE EXTENSION								\$9,706	BERKELEY CO SALES TAX- \$4,000,000
(BERKELEY COUNTY)		1706 C	L						FEDERAL -\$ 1,600,000
SAFETEA-LU # 416		0	4000 C					\$4,000	SCDOT MATCH - \$ 341,384
BERLIN MYERS INTERCHANGE EXTENSION ✓ ✓									SPENDING LIMITATION
SAFETEA-LU # 441 *									FEDERAL -\$ 6,400,000
	1088								MATCH - \$ 1,365,536
MUSC ROADWAY ENHANCEMENTS								\$9,100	MATCHING AGENCY - LOCAL
SAFETEA-LU # 995 *									FEDERAL -\$ 3,600,000
		\$9,100 C							LOCAL - \$5,500,000
US 17 / BOWMAN RD. INTERCHANGE								\$7,316	MATCHING AGENCY - LOCAL
SAFETEA-LU # 1238		3704 R							04 & 05 APPROPRIATIONS
(MATCHING AGENCY - TOWN OF MT. PLEASANT)	816		3612 C						
PORT ACCESS ROAD (Connecting to I-26) 🗸 🗸								\$7,473	MATCHING AGENCY - LOCAL
SAFETEA-LU # 4872 *									FEDERAL -\$ 10,000,000
	1700	7473 C							MATCH - \$ 2,133,650
DEMOLITION OF THE OLD COOPER RIVER BRIDGES									SPENDING LIMITATION
(CHARLESTON COUNTY)									FEDERAL -\$ 5,000,000
SAFETEA-LU # 4881 *	850								MATCH - \$ 1,066,825
US HIGHWAY 17			3,820 C					\$3,820	SAFETEA-LU EARMARK & TCSP GRANT
(WIDENING FROM ISLE OF PALMS CONNECTOR TO A POINT NEAR DARRELL CREEK TRAIL &			10000 C					\$10,000	SCDOT FEDERAL MATCH PROGRAM
HUNGREYNECK INTERCHANGE PROJECT)		2,916 P	T			T		\$65,721	FUNDS FROM CHAS. CO.
SAFETEA-LU # 4891 SC* & TCSP #09SC007		950 R		0 R	0 R				TRANSPO. SALES TAX
MATCH TO BE PROVIDED BY TOWN OF MT. PLEASANT & CHAS CO.				20000 C	20000 C	18000 C	3855 C		MATCHING AGENCY - LOCAL
	1	11			***		***		
SAFETEA-LU EARMARK TO	TAL \$4,454	\$21,983	\$21,432	\$20,000	\$20,000	\$18,000	\$3,855	\$37,415	

## CHATS FINANCIAL STATEMENT (CONT)

	ENHANCEMENT PROJECTS	FY	FY	FY	FY	FY	FY	FY	COST	REMAINING CHATS COST		FUNDING
		2009	2010	2011	2012	2013	2014	2015	(2010-2015)	(2016+)		
	SAWMILL HIKER / BIKER - TRAIL SCHOOLHOUSE CONNECTIONS (TOWN OF SUMMERVILLE) Sawmill Branch Trail near 6th Street and Sawmill Branch Trail near Greenwave Blvd.										STP TOTAL -	\$
	(TOWN OF SOMMER VILLE) Sawmiii Blanch Haii near our Sheet and Sawmiii Blanch Haii near Greenwave Bivd.	\$72									MATCH -	\$
4	AVONDALE STREETSCAPING	ΨIZ									STP	\$2
	(CITY OF CHARLESTON) Approximately 860 feet along Savannah Highway between Daniel St. and Nicholson St.										TOTAL -	\$3
	(FY '04) *\$200,000 transferred from FY01 Rail ROW Project	354									MATCH -	\$
5	LINCOLNVILLE AVE. PARKWAY - PHASE II										STP	\$1
l	(TOWN OF LINCOLNVILLE)										TOTAL -	\$1
	(FY '04)	109									MATCH -	\$
6B	COLEMAN BLVD										STP	\$3
	(TOWN OF MT. PLEASANT) Coleman Blvd @Whilden St., Peltzer Dr. to Whilden St.										TOTAL -	\$3
	(FY '04)	\$305									MATCH -	
1	LINCOLN AVENUE IMPROVEMENT- PHASE III (TOWN OF LINCOLNVILLE) West Smith St. east to Town Limits										STP TOTAL -	\$° \$2
	(FY '05)	160									MATCH -	92
3	GAHAGAN PLANTATION CONNECTOR TRAIL	100									STP	
	TOWN OF SUMMERVILLE) Gahagan Plantation Community Park to Sawmill Branch Trail										TOTAL -	\$
	(FY '05)	78									MATCH -	\$
	FT JOHNSON ROAD BIKEWAY & MULTI-USE TRAIL										STP	\$
ļ	(CHARLESTON COUNTY) East of Harborview Road from SCDOT Station 183 to Station 224				]						TOTAL -	\$1
	(FY '05)	85		ļ		ļ			ļ		MATCH -	
	JOHNNIE DODDS BLVD										STP	\$
ļ	PEDESTRIAN ACCESS										TOTAL - MATCH -	\$
1	(TOWN OF MT. PLEASANT) 3545' between Coleman Blvd and Houston Northcutt. (FY '05)	112									WIATOR -	
	BRIDGE VIEW DRIVE SIDEWALK	112		<del> </del>	1	1					STP	\$
	(CHARLESTON COUNTY) County Public Service Building to Public Boat Landing				ĺ						TOTAL -	\$
1	(FY '05)	182									MATCH -	Ť
١	EAGLE-CHANDLER BRIDGE CREEK TRAIL										STP	\$
	(DORCHESTER COUNTY) Along the banks of the Eagle and Chandler Bridge creeeks between Ladson and Miles Jamison Rds	s.(06)									TOTAL -	\$
	(FY06 & FY08) Ladson Road to Hummingbird Dr. ('08)	381									MATCH -	
	HIGHWAY 78 TREE PLANTING										STP -	
- 1	(CITY OF NORTH CHARLESTON) Approx. 2 miles between Interstate 26 and US 52.										TOTAL -	
	(FY '06)	40									MATCH -	
	SAWMILL BRANCH TRAIL-PHASE V & VI										STP -	\$
	(TOWN OF SUMMERVILLE) US 17A at East Luke St to the Sawmill Branch Canal to US 78 (07) Connections to several neighborhoods along trail (08)										TOTAL -	\$
ŀ	(FY07 & FY08)	240									MATCH -	
	MUNICIPAL CENTER HIKER-BIKER TRAIL	2.0									STP	\$
,	(TOWN OF GOOSE CREEK) From Municipal Center to the Lake ('07) Around the lake behind the Municipal Center ('08)										TOTAL -	\$
	(FY07 & FY08)	232									MATCH -	
	COLEMAN BLVD. LANDSCAPING / PEDESTRIAN PHASE III-E										STP	\$
ŀ	(TOWN OF MT. PLEASANT)										TOTAL -	
	(FY07 & FY08) SIDEWALK PROJECT PHASE IV-OLD FORT RD.	205									MATCH -	
											STP TOTAL -	
	(DORCHESTER COUNTY) From Parlor Road NB along Old Fort Rd approx. 0.6 miles (FY '07)	219									MATCH -	
	ASHLEY RIVER BIKE AND PED. FACILITY	219							\$200		STP	:
	(City of Charleston) Approx. 5500 Linear Ft from Albemarle Rd across the Ashley River Bridge to Lockwood Blvd.								Ψ200		TOTAL -	
ı	(FY08)			200	ĺ						MATCH -	
	DORCHESTER ROAD Multi-Use Path										STP	
	(City of North Charleston) 2500' from Club Course Dr. toward Ashley Phosphate Rd.				ĺ						TOTAL -	
	(FY08)	106		<u> </u>	ļ	<u> </u>			ļ		MATCH -	
	STATION MARKER POSTS				ĺ						STP	
ŀ	(Town of Sullivan's Island) 55 locations throughout the island										TOTAL -	
	(FY08) HORIZON VILLAGE @ NOISETTE CREEK (FKA RIVERS VILLAGE @ NOISETTE CREEK)	19		1		1					MATCH - STP	
1	HORIZON VILLAGE @ NOISETTE CREEK (FKA RIVERS VILLAGE @ NOISETTE CREEK) (City of North Charleston)										TOTAL -	
ı	(FY02)	131			ĺ						MATCH -	
-	NORTH THIRD STREET PED FACILITY	.51		1	ì	1	1		1		STP	
ŀ	(Town of Summerville) Approx. 2190 Linear FT. from 500' south of Berlin Myers Pkwy. to Cedar St.				ĺ						TOTAL -	
!	(FY03)	51		<u> </u>		<u> </u>					MATCH -	
	WEST 9th STREET PED. FACILITY										STP	
ŀ	(Town of Summerville) North Cedar and W. 9th North to the Presbyterian Home (Approx. 1000 Linear Ft.)										TOTAL -	
	(FY06)	48		<b>.</b>		<b>.</b>					MATCH -	
ŀ	COLEMAN BLVD. LANDSCAPING PHASE III-D										STP	
ı	(Town of Mount Pleasant)	444									TOTAL -	
	(FY06)	144		<del> </del>	<del>                                     </del>	1					MATCH -	
	PATRIOT BLVD. BIKEWAY (City of North Charleston) From Appian Way to Club Course Dr										STP TOTAL -	
ı	(City of North Charleston) From Applan Way to Club Course Dr (FY07)	140			ĺ						MATCH -	
	BOONEHILL RD. SIDEWALK	140		<del> </del>		<del> </del>					STP	
	(Town of Summerville) From Carolina St. to Luden Rd. along Boonehill Rd.										TOTAL -	
	(FY06)	165			]						MATCH -	
					-	-			-			

KEY: P - PRELIMINARY ENGINEERING R - RIGHT OF WAY C - CONSTRUCTION CA - CAPITAL PURCHASE OP - OPERATING

Page 155

 $<sup>\</sup>checkmark$  INCLUDES CARRYOVER FUNDS:  $\checkmark$   $\checkmark$  - FUNDS WILL SUBSTITUTE CHATS GUIDESHARE FOR THIS PROJECT IN 06/07

<sup>▼ ▼ -</sup> MATCH PROVIDED BY SOFT MATCH FROM PREVIOUSLY COMPLETED PROJECT DESIGN CONTRACTS, AND ANTICIPATED SC GENERAL FUND APPROPRIATION IN 2006

<sup>\* -</sup> FEDERAL AMOUNT SHOWN IS THE MAXIMUM AMOUNT IN SAFETEA-LU THAT MAYBE DISTRIBUTED OVER 5 YEARS (FY 2005 - 2009). ACTUAL FUNDING CURRENTLY AVAILABLE RESULTING

### **CHATS FINANCIAL STATEMENT (CONT)**

		308					\$308	ST		\$308,0
		308								
		308							OTAL -	\$385,00
								MA	ATCH -	\$77,0
							\$188	ST	P	\$188,00
									OTAL -	\$235,00
		188						MA	ATCH -	\$47,00
							\$231	ST	P	\$231,17
										\$288,96
		231						MA	ATCH -	\$57,79
							\$71	ST	P	\$71,31
								TC	OTAL -	\$89,14
		71						MA	ATCH -	\$17,83
							\$313	ST	P	\$312,80
								TC	OTAL -	\$391,00
		313						MA	ATCH -	\$78,20
							\$22	ST	P	\$21,96
								TC	OTAL -	\$27,45
		22						MA	ATCH -	\$5,49
							\$367	ST	P	\$366,50
								TC	OTAL -	\$458,12
		367						MA	ATCH -	\$91,62
							\$86	ST	P	\$86,24
							·	тс	OTAL -	\$107,80
		86						MA	ATCH -	\$21,56
AL		\$1,586					\$1,586			
	TAL \$3,578		313 22 367 TAL \$1,586	71 313 22 367  86 TAL \$1,586	71 313 22 367 86 **I,586	71 313 22 367 86 \$1,586	71 313 22 367 86 \$1,586	231 \$71 \$71 \$71 \$313 \$313 \$313 \$22 \$22 \$22 \$367 \$367 \$86 \$86 \$1,586 \$1,586 \$1,586	231	TOTAL - MATCH -   STP   TOTAL - MATCH -

1 A	AFF DOUTED TO COULD DECORATE (CDCC)	FY	FY	FY	FY	FY	FY	FY	TIP COST	REMAINING CHATS COST	FINIDING	
	SAFE ROUTES TO SCHOOL PROGRAM (SR2S)	2009	2010	2011	2012	2013	2014	2015	(2010-2015)	(2016+)	FUNDING	
()	ALSTON MIDDLE SCHOOL										STP -	\$200,000
	Dorchester Co. School District)										TOTAL -	\$200,000
	FY07)	200									MATCH -	\$0
	COLLEGE PARK ELEMENTARY SCHOOL										STP -	\$200,000
	Berkeley Co. School District)										TOTAL -	\$200,000
	FY07)	200									MATCH -	\$0
	COLLEGE PARK MIDDLE SCHOOL										STP -	\$200,000
	Berkeley Co. School District)										TOTAL -	\$200,000
	FY07)	200									MATCH -	\$0
	HUNLEY PARK ELEMENTARY SCHOOL										STP -	\$200,000
	Charleston Co. School District) FY07)	200									TOTAL - MATCH -	\$200,000
	STONO PARK ELEMENTARY SCHOOL	200			-						STP -	\$200,000
	Charleston Co. School District)										TOTAL -	\$200,000
	FY07)	200									MATCH -	\$200,000
	BOULDER BLUFF ELEMENTARY SCHOOL	200									STP -	\$200,000
	Berkeley Co. School District)										TOTAL -	\$200,000
	FY08)	200									MATCH -	\$0
	MIDLAND PARK ELEMENTARY SCHOOL										STP	\$200,000
	City of North Charleston)										TOTAL -	\$200,000
	FY08)	200									MATCH -	\$0
	BEECH HILL ELEMENTARY SCHOOL										STP -	\$200,000
(*	Dorchester Co. School District)										TOTAL -	\$200,000
	FY08)	200									MATCH -	\$0
4 8	STILES POINT ELEMENTARY SCHOOL										STP	\$200,000
(*	Charleston Co. School District)										TOTAL -	\$200,000
	FY08)	200									MATCH -	\$0
	SAFE ROUTES TO SCHOOL PROGRAM SUBTOTAL	\$1,800							\$1,800			

\$162,979 \$178,000 \$138,959 \$97,015 \$78,312 \$37,632 \$24,097

GRAND TOTAL